

SPECIAL ANNOUNCEMENT REGARDING PLANNING AND ZONING COMMISSION MEETINGS

Under Section 610.015 of the Missouri Sunshine Law provides that members of the Planning and Zoning Commission who are not physically in the Council Chambers can participate and vote on all matters when an emergency exists and the nature of the emergency is stated in the minutes.

The U.S., and the World, is in a state of emergency due to the Coronavirus--Covid-19. The Missouri Governor and the County Executive directed all citizens to limit meetings and gatherings to a few people to avoid the spread of the Coronavirus. Therefore, members of the Planning and Zoning Commission have elected to participate in this meeting electronically so that we are compliant with such Orders and for the public health and safety of each other and the general public.

To follow along with the Planning and Zoning Commission meeting, please see the instructions below. To make a comment during the public comment portion of the meeting, you will need to access via the Zoom application and click the hand icon to "raise your hand". Raised hands will be called on in the order received. Please note, if dialing in from a phone, you will "raise your hand" by dialing *9.

You are invited to a Zoom webinar.

When: November 4, 2020 7:00 PM Central Time (US and Canada)

Topic: Planning & Zoning Commission

Please click the link below to join the webinar:

https://zoom.us/j/93098952643?pwd=eFNwdFFrS1V6cmFTNTd2V0M0U1VNZz09

Passcode: 793987

Or iPhone one-tap:

US: +16468769923,,93098952643#,,,,,0#,,793987# or

+13017158592,,93098952643#,,,,,0#,,793987#

Or Telephone:

Dial(for higher quality, dial a number based on your current location):

US: +1 646 876 9923 or +1 301 715 8592 or +1 312 626 6799 or +1 346 248 7799 or +1 408 638 0968 or +1 669 900 6833 or +1 253 215 8782

Webinar ID: 930 9895 2643

Passcode: 793987

International numbers available: https://zoom.us/u/akjeh7FV6

A digital copy of the packet for this meeting may be accessed by clicking on the event for this meeting on the City's website calendar at the following link: https://www.kirkwoodmo.org/services/events-calendar.



Planning & Zoning Commission Agenda Wednesday, November 4, 2020, 7:00 p.m. Via Zoom Virtual Meeting Posted October 28, 2020

- I. ROLL CALL
- II. APPROVAL OF THE MINUTES OF THE OCTOBER 21, 2020, MEETING
- III. UNFINISHED BUSINESS
 - PZ-30-20 SITE PLAN REVIEW VILLA DI MARIA MONTESSORI SCHOOL, 1280 SIMMONS Submitted: 3-27-20 Automatic Recommendation: 11-21-20 Petitioner's Agent, Helen Lee (Subcommittee – Commissioners Feiner and Klippel) Opportunity for Public Comment

IV. NEW BUSINESS

 PZ-6-21 SPECIAL USE PERMIT AMENDMENT – PEPPE'S APT. 2, 800 S GEYER Submitted: 10-15-20 Automatic Recommendation: 2-12-21 Petitioner, Giuseppe Profeta

V. COMMISSION/STAFF (INTERNAL) ITEMS

- 3RD QUARTER REPORT ON ENVISION KIRKWOOD 2035
- 2. DEVELOPMENT PROJECT UPDATE

VI. PLANNING AND ZONING SCHEDULE:

- 1. NOVEMBER 18, 2020 7:00 P.M. (VIA ZOOM)
- 2. DECEMBER 2 AND 16, 2020 7:00 P.M. (VIA ZOOM)

Staff Liaison: Jonathan Raiche; Phone: (314) 984-5926; Email: RaicheJD@kirkwoodmo.org

Kirkwood Planning and Zoning Commission: Chairman Jim Adkins, Commissioners Allen Klippel, Jim O'Donnell, James Diel, David Eagleton, Ron Evens, Tom Feiner, Sandy Washington, and Mary Lee Salzer-Lutz.

Accommodation: The City of Kirkwood is interested in effective communication for all persons. Persons requiring an accommodation to attend and participate in the meeting should contact the City Clerk at 314-822-5802 at least 48 hours before the meeting. With advance notice of seven calendar days, the City of Kirkwood will provide interpreter services at public meetings for languages other than English and for the hearing impaired. Upon request, the minutes from this meeting can be made available in an alternate format, such as CD by calling 314-822-5802.

RECOMMENDATIONS SUBMITTED TO COUNCIL

ZONING, SUBDIVISION, SIGN CODE RE-WRITE

January 29: P&Z recommended approval.

February 6: City Council scheduled public hearing for February 27, 2020 at 6 p.m.

February 27: Public hearing held.

2. PZ-15-20 MIXED USE/SITE PLAN REVIEW IN B-2-KIRKWOOD FLATS, 426 N KIRKWOOD

July 14: P&Z recommended denial. Awaiting public hearing at the City Council.

August 14: City Council scheduled public hearing for October 22 at 6 p.m.

October 22: Public hearing held.

 PZ-28-20 ZONING CODE AMENDMENT, SPECIAL USE PERMIT (ASSISTED LIVING), AND SITE PLAN REVIEW FOR MIXED-USE DEVELOPMENT IN B-2 ZONING DISTRICT 300 NORTH KIRKWOOD ROAD

September 2: P&Z recommended approval.

October 1: Public hearing held.

October 15: Bill 10850 amending the Zoning Code failed by a vote of 0 to 6.

4. PZ-2-21 SITE PLAN REVIEW - MULTI FAMILY, 134-138 WEST MADISON AVE

September 16: P&Z recommended approval.

September 17: City Council scheduled public hearing for October 15, 2020.

October 15: Public hearing held, Resolution to be on November 19 agenda.

PZ-3-21 SPECIAL USE PERMIT (RESTAURANT WITH OUTDOOR SEATING)
 AND SITE PLAN REVIEW – TELEO COFFEE, 132 W MONROE

October 7: P&Z recommended approval.

October 8: City Council scheduled public hearing for November 5.

6. PZ-4-21 SPECIAL USE PERMIT (MOTOR VEHICLE ACCESSORY AND RELATED INSTALLATION) – PLATINUM TINTING, 538D LEFFINGWELL AVENUE

October 7: P&Z recommended approval.

October 8: City Council scheduled public hearing for November 5.

STATUS OF APPROVALS

5.

 PZ-24-18 SPECIAL USE PERMIT & SITE PLAN – BP, 10901 MANCHESTER Perf guar/fee, Water/Fire, and ARB prior to 4-5-21.

PZ-08-20 SPECIAL USE PERMIT AND SITE PLAN REVIEW – AUDI KIRKWOOD
Perf guar/fee, consolidation plat w/easements, MoDOT, MSD, ARB & permit by 9-19-21.

 PZ-13-20 SITE PLAN – TOWNES AT GEYER GROVE, 11204-11224 BIG BEND ARB, StLCo DOT, MDNR, & MSD approval; and Fire/Water prior to 1-16-21.

 PZ-23-20 FINAL B4 PLAN – GENERAL RETAIL AND SPECIAL USE PERMIT (RESTAURANT WITH DRIVE-THRU), 10463 MANCHESTER ROAD
 Perf. guarantee/fee, signal timing study, MSD, and Water/Fire prior to 4-16-21.

PZ-24-20 FINAL B4 PLAN – FIRST COMMUNITY C.U., 10357 MANCHESTER

Perf quar/fee, ARB, MSD prior to 2-20-21

 PZ-27-20 ZONING CODE AMENDMENT, SITE PLAN REVIEW, AND SUBDIVISION (2 LOTS) – COMMERCE BANK, 350 NORTH KIRKWOOD ROAD Recorded copy of subdivision plat by 1-1-21 and Perf guar/fee, recorded cross-access easement, demo permit, MSD, ARB prior to 10-1-21.

y:\planningandzoning\agendas\201104b.docx



CITY OF KIRKWOOD PLANNING AND ZONING COMMISSION Via Zoom Virtual Meeting October 21, 2020

PRESENT:

ABSENT:

Jim Adkins, Chairman
James Diel, Vice Chairman
David Eagleton, Secretary/Treasurer
Allen Klippel
Jim O'Donnell
Ron Evens
Tom Feiner
Sandy Washington
Mary Lee Salzer-Lutz

Pursuant to notice of meeting duly given, the Planning and Zoning Commission convened on Wednesday, October 21, 2020, at 7:00 p.m. via Zoom Virtual Meeting. Planning and Development Services Director Jonathan Raiche and Administrative Assistant Patti Dodel also attended the meeting.

Chairman Adkins called the meeting to order at 7:00.

Planning and Development Services Director Jonathan Raiche stated for the record that under Section 610.015 of the Missouri Sunshine Law provides that members of the Planning and Zoning Commission who are not physically in the City Hall can participate and vote on all matters when an emergency exists and the nature of the emergency is stated in the minutes. So, let the minutes reflect that the U.S., and the World, is in a state of emergency due to the Coronavirus. The Missouri Governor and the County Executive directed all citizens to limit the number of attendees for meetings and gatherings to avoid the spread of the Coronavirus. Therefore, members of the Planning and Zoning Commission have elected to participate in this meeting electronically so that we are compliant with such Orders and for the public health and safety of each other and the general public. To make a comment during the public comment portions of the meeting, you will need to use the following methods. If you are accessing the meeting via the Zoom application/program, then you should click the hand icon on the bottom of your screen to "raise your hand". If you are accessing the meeting solely using a dial-in phone line, you will need to "raise your hand" by dialing *9. All individuals with raised hands will be called upon and unmuted one at a time. Please begin your comment by providing your name and address for the record. Also, please note, that the chat feature of the Zoom meeting will not be monitored by staff or the Commissioners.

Chairman Adkins informed the audience of the procedure for making comments regarding items on the agenda requiring Site Plan Review approval and announced that Commissioner Diel was absent but expected to arrive.

 Motion was made by Commissioner O'Donnell and seconded by Commissioner Eagleton to approve the minutes as written for the October 7, 2020, meeting.

Roll Call:

"Yes" Chairman Adkins Commissioner Klippel "Yes Commissioner O'Donnell "Yes" Absent Commissioner Diel "Yes" Commissioner Eagleton "Yes" Commissioner Evens "Yes" Commissioner Feiner "Yes" Commissioner Salzer-Lutz Commissioner Washington "Yes"

The motion was unanimously approved.

 PZ-5-21 SITE PLAN REVIEW (MULTI FAMILY) – 144 WEST ADAMS AVE Submitted: 10-1-20 Automatic Recommendation: 1-29-21 Petitioner's Agent, Adam Hartig

Planning and Development Services Director Jonathan Raiche stated a similar project was proposed on this property earlier this year. This lot on the southeast corner of Clay Avenue and Adams Avenue currently contains a vacant one-story office building most-recently occupied by an optometrist office and the Spanish Club House. Last year, multi-family use was added as a permitted use in the B-2 Zoning District when not located on a street designated as mandatory commercial in the Downtown Master Plan. Adams Avenue is designated as mandatory commercial; however, Clay Avenue is not. An amendment to the Framework Plan would be required to remove the requirement for commercial use at this corner. The multi-family building (PZ-26-20) proposed in February 2020 included four units and the current proposal is three units. Underground storm water detention chambers are proposed under the drive aisle adjacent to the garages.

The proposed three-story building would contain three two-car garages on the first floor and one condominium unit on each of the second and third floors on the east side of the building and one condominium unit occupying the second and third floors on the west side of the building. A front entry would provide pedestrian access to Adams Avenue. The building would be set back from Clay Avenue 9 feet and 7.5 feet from Adams Avenue (St. Louis County right-of-way). There are four canopy trees proposed on Adams Avenue and two understory trees on Clay Avenue. In addition, low-lying shrubs would be planted on the northern edge of the eastern and western sides of the building and along Adams Avenue. The elevator would provide access to a roof top deck, with outdoor living space allocated for each unit with common area to include irrigated potted plants. The maximum building height allowed is 40 feet, and the proposed building height is 53 feet at the top of the elevator shaft.

Commissioner Diel joined the proceedings during Mr. Raiche's comments.

In response to Commissioner Feiner's questions regarding the proposal submitted in February, Mr. Raiche responded that the four-unit building complied with the height requirement and had received a positive recommendation from the Commission. A public hearing before the City Council had been scheduled for March 19, which was cancelled due to COVID19; and the applicant subsequently withdrew their request.

Adam Hartig stated the current owner of the property proposes to occupy the two-level unit. An open-aired cover would partially cover the roof top deck. Their engineer is still engaged with M.S.D. regarding storm water mitigation. Mr. Hartig added that the trees would exceed the minimum caliper requirement.

Mr. Raiche added that staff contacted M.S.D. in February regarding the previous proposal, and was advised the area would be treated as an undeveloped grass field due to the storm water issues.

John Odom, of JSO Services, stated the rooftop deck would be covered with pavers and that some of the landscaping on the rooftop could be seen by pedestrians on the street. A portion of the rooftop covering would be open and a portion would provide a dry component.

In accordance with Section 220.6 of the Zoning Code, Chairman Adkins asked if there was anyone in the audience who had comments concerning the site plan, and no one responded.

Chairman Adkins appointed Commissioners Klippel and Washington to the Subcommittee. A subcommittee meeting will be held via Zoom on October 28 at 8:30 a.m.

4. Planning and Development Services Director Raiche stated the City Council failed to approve the bill to amend the Zoning Code to add Assisted Living as a Special Use Permit category in the B-2 Zoning District for Allegro/Opus' project (PZ-28-20) at 426 North Kirkwood Road; the City Council is holding a public hearing on October 22 via Zoom on the revised plan for Kirkwood Flats/The James (PZ-15-20) with a reduction in the number of units from 174 to 152; the Council held a public hearing on October 15 for the multi-family project at 134-138 West Madison with a Resolution on their November 19 agenda; additional information was submitted by Villa Di Maria with a Subcommittee Report expected on the November 4 P&Z agenda; and information submitted by Starbucks (PZ-29-20) is being reviewed by staff.

There being no further business, motion was made by Commissioner Evens and seconded by Commissioner Feiner to adjourn at 8:11 p.m. The next meeting will be held via Zoom on November 4, 2020, at 7 p.m.

Jim Adkins, Chair

David Eagleton, Secretary/Treasurer

Upon request, these minutes can be made available within three working days in an alternate format, such as CD, by calling 314-822-5822. Minutes can also be downloaded from the City's website at www.kirkwoodmo.org, then click on City Clerk, Boards & Commissions, Planning & Zoning Commission.

CITY OF KIRKWOOD PLANNING AND ZONING COMMISSION SUBCOMMITTEE REPORT NOVEMBER 4, 2020

PETITION NUMBER:

PZ-30-20

ACTION REQUESTED:

SITE PLAN REVIEW

PROPERTY OWNER:

VILLA DI MARIA MO CORP

APPLICANT:

VILLA DI MARIA MONTESSORI

APPLICANT'S AGENT:

HELEN LEE, TAO & LEE ASSOCIATES

PROPERTY LOCATION:

1280 SIMMONS AVENUE

ZONING:

R-4, SINGLE-FAMILY RESIDENTIAL DISTRICT

DRAWINGS SUBMITTED:

SURVEY AND SITE PLAN PACKET (15 SHEETS) PREPARED BY TAO & LEE ASSOCIATES, FRONTENAC ENGINEERING, DG2 DESIGN, AND ST LOUIS LIGHTING GROUP STAMPED "RECEIVED JULY 31, 2020, CITY OF

KIRKWOOD PUBLIC SERVICES DEPARTMENT"

TRAFFIC ASSESSMENT PREPARED BY LOCHMUELLER GROUP DATED

OCTOBER 13, 2020

DESCRIPTION OF PROJECT:

The applicant is requesting consideration for Site Plan approval for two additional phases to complete their campus redevelopment. The subject site contains a Montessori school that has been located on the current site since 1987. The school serves children from ages 2 ½ years old through age 12. In addition to the normal school-year, a summer day-camp is operated that serves children from ages 5 through 15. A previous phase was completed in May of 2017 and included an elementary classroom building for 95 students, open-air pavilion, pool house, playing field and the majority of the infrastructure and utility work for the entire redevelopment. The site currently includes 6 classrooms with a current enrollment of 185 students and approximately 20 teachers and staff. The school operates between 7:45 am and 4:45 pm.

The current proposal has been structured in two separate phases that are proposed over the next 7 years. The first phase is proposed to include a classroom building and is anticipated to start construction in the summer of 2021 with completion by summer of 2022. The second phase includes an administrative building and multipurpose room and is anticipated to start construction 3-5 years after the completion of the first phase. Section A-220.8 of the Zoning Code allows consideration of phased site plans when a specific timeline is stipulated. The applicant originally indicated that the student enrollment would remain unchanged, but indicated their desire to request an increased enrollment at the subcommittee meeting. The applicant has provided an updated traffic assessment and is requesting the ability for enrollment to increase from the current 185 students to 215 students. It is worth noting that the original traffic assessment was conducted in 2017 and was based upon the enrollment of 175 students that existed at that time. An updated traffic assessment regarding potential impacts of this proposed enrollment increase has been provided and is discussed later in this report.

COMPREHENSIVE PLAN, LAND USE AND ZONING:

The site is designated as being located in the General Residential land use category on the EnVision Kirkwood 2035 Future Land Use Map. Institutional Uses & Utilities (Churches, Schools, Government Facilities) are listed in this land use category as an appropriate development type.

The subject property is currently zoned R-4, Single-family Residential District. Kindergarten and elementary schools are listed as a permitted use in the R-4 District.

Surrounding land uses and zoning include the following:

To the north:

The site is bounded by the City limits with residential development in the City of

Huntleigh located to the north.

To the south:

Across Belva Avenue, there are single-family residential homes zoned R-4.

To the east:

There are single-family residential homes zoned R-4.

To the west:

Across Simmons Avenue, there are single-family residential homes zoned R-4.

DEPARTMENTAL/AGENCY COMMENTS:

Electric:

1. Previous phase was built with the full redevelopment capacity in mind.

Water:

No Comments.

Engineering:

- Conceptual storm water management plans shall be submitted to Metropolitan St. Louis Sewer District (MSD) and City for review prior to City Council Approval.
- Provide conceptual approval from Missouri Department of Transportation (MODOT).
- 3. It is recommended that a note be added to Sheet SDP 1.2 that the total maximum number of students is 180 and the total maximum number of teacher/staff is 20 at the completion of Phase 2. If this is the case, the traffic assessment would not require an update.
- Remove and replace the non-ADA compliant sidewalk along the Simmons Frontage in front of Phase 1 Building with the Phase 1 construction.
- ADA Truncated domes shall only be used at intersections of public streets.Remove them from the plan at the entrance off of Simmons.

Building/Fire:

- 1. Identify, on the site plan, the 3 closest fire hydrants and provide distances to each.
- Provide fire hydrant flow testing data.
- 3/ Identify and detail the current fire apparatus road running from Simmons to the elementary school building.
- 4. Fire lanes (no parking or stopping) to be located and detailed on site plan.
- 5. Occupant load limit to rooms; to be reflected on the occupancy permit.
- 6. ARB review required prior to issuance of building permits.

Forester:

No Comments.

The applicant has provided responses and/or revised plans that address all of the departmental comments above.

SITE ELEMENTS ANALYSIS:

Structures

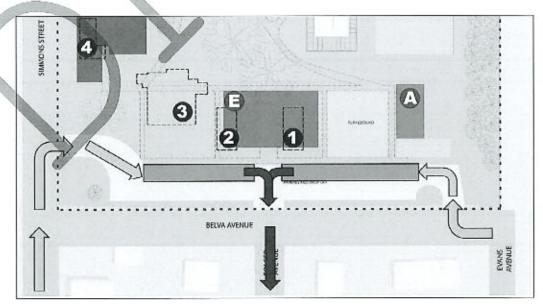
There are two new building proposed, one along Simmons Avenue and one along Belva Avenue, near the southwest corner of the subject site. These two buildings would replace three smaller existing buildings. The proposed classroom building along Simmons Avenue will be approximately 20' from the property line and have a height of 22'. The Zoning Code allows for a reduced front yard setback of 20' on properties that have been previously developed. The proposed setback from Simmons Avenue is greater than the two existing structures found along Simmons Avenue. The administration building along Belva will be approximately 80' from the property line and have a height of 25'. The new buildings would be connected within the site by pedestrian paths and open greenspace.

While the building code would allow for an increased occupancy, the applicant had previously agreed to an enrollment cap in recognition of the limitations of the existing roadway system and their site to accommodate greater numbers of students. City Staff recommends that a total maximum enrollment of 215 students and a maximum of 20 employees be placed upon the occupancy permits for the subject site. These recommendations are based upon the information provided in the updated traffic assessment by Lochmueller Group.

Site Access, Parking, & Traffic

The subject site has two primary entrances proposed, one from Simmons Avenue and one from Evans/Belva Avenue. The primary exit from the site is a single point on Belva Avenue directly opposite the intersection with Folger Avenue. Site circulation is proposed in a one-way direction both from the Simmons Avenue and Evans Avenue entrances heading toward the center of the site and out in the centralized exit point. In addition to these primary vehicle areas, there is a secondary access point at the north end of Simmons Avenue that will serve as access for the dumpster enclosure and for emergency fire department access.

The primary vehicle circulation area on the site will also serve as the pick-up/drop-off areas. This drop-off area provides room for approximately 23 vehicles to queue along the northern internal curb. Cars would queue in one single-file line that would originate from Simmons Avenue and one single file line that would originate from Evans Avenue. The parking lot is designed with one-way traffic from each direction that converges in the middle of the site and exits onto Belva Avenue near Folger Avenue (see diagram below). With the pick-up/drop-off lanes in use, there is still adequate width within the parking lot for a one-lane bypass to allow continued circulation within the site and uninterrupted access to the majority of the parking spaces.



An original traffic assessment was conducted in 2017 when the applicant applied for this expansion; however, that application was withdrawn early in the process. The 2017 assessment was based upon the premise that the then-enrollment of 175 students and 20 full-time staff would not be increased. Since 2017, the student enrollment was increased to 185. The applicant has decided to provide an updated assessment that addresses traffic impacts if the student enrollment were to increase from 175 students (2017 enrollment) to 215 students. The updated assessment indicates that the increase of 40 students would generate an additional 34 trips in the AM peak hour and 10 trips in the PM peak hour. The assessment also indicates that this increase in trips generated would not have a substantial impact on the operating condition for the adjacent neighborhood. The increased enrollment is also anticipated to create an increase in queued vehicles from the original 18 vehicles to 22 vehicles which can be accommodated in the designated areas.

The subcommittee believes that a request for an increase in the student population from the current 185 students to 215 students should be presented to the public and to the larger Planning & Zoning Commission for further discussion. A condition to limit the student enrollment to the current 185 students has been included as a condition of this recommendation with the understanding that the requested increase to 215 students would be discussed by the Commission.

The 2017 assessment included a recommendation to the City of Kirkwood to prohibit left-turns from Simmons Avenue onto Manchester Road during peak traffic hours. This limitation would need to be implemented by the City and is not under the purview of the applicant. This recommendation has been provided to the City Engineer and will be evaluated by the City's inter-departmental traffic committee.

The proposed site plan includes 42 parking spaces (including 2 ADA spaces) which exceeds the minimum parking requirement in the Zoning Code which would require 1 parking space per employee and 1 per classroom for a total of 26 parking spaces.

Landscaping

The landscape requirements for a redevelopment project require a total of 25 canopy trees along the two street frontages in addition to what was provided during the first phase previously constructed. The proposed landscape plan exceeds the street frontage tree requirement while also providing the required shrubs and parking lot island trees for the parking lot. In addition to the required landscaping, the applicant has indicated various plantings within the MSD-required water quality basins along Belva Avenue and various plantings throughout the interior of the site.

To accommodate the demolition of existing buildings and construction of new buildings, there are various existing trees that are proposed to be removed during construction; however, the tree protection plan has made an effort to preserve as many trees as possible that are significant and in good health. The combination of the tree preservation plan and proposed new landscaping meets the various landscaping requirements for redevelopment and provides a continuity with the first completed phase.

DISCUSSION:

Zoning Matters signs were placed on the property on July 9, 2020. The request was introduced at the Planning & Zoning Commission meeting held via Zoom on July 15, 2020. A subcommittee meeting was subsequently held via Zoom on July 28, 2020. A list of attendees of the subcommittee meeting can be seen in Exhibit A. The overall proposal was discussed at the subcommittee meeting with attention to the following items:

 After discussion about maintaining the current enrollment, the applicant indicated that their traffic consultant believed an increase of approx. 20 students could be accommodated without negative consequences. This was later clarified in an updated traffic assessment indicating that

November 4, 2020 Page 4

- a total enrollment of 215 students would not have negative effects on traffic for the adjacent neighbors.
- The applicant indicated that their extended timeline provides flexibility needed to allow fundraising for the expansion. A permit deadline of August 2022 for Phase 1 and August 2025 was requested.
- The applicant clarified that the stormwater runoff will be accommodated through a combination of features already constructed and features proposed with the new site plan. MSD review and approval is required.
- 4. Staff confirmed that a required route for construction traffic would be designated by Staff.

RECOMMENDATION:

The Subcommittee recommends that the Site Plan Review application be <u>approved</u> with the following conditions:

- The project shall be constructed and maintained in accordance with the plans referenced in the Drawing Submitted portion of this report, except as noted herein.
- As allowed by Section A-220.8, an alternative phased timeline for construction is approved. In contrast to the normal initial 12 month period, permits for construction of Phase 1 shall be obtained by August 31, 2022. Permits for construction of Phase 2 shall be obtained by August 31, 2025.
- 3. The total student enrollment shall be restricted to a maximum of 185 students.
- 4. The existing internal circle drive shall be disconnected during construction of phase 1 to prevent non-construction vehicles from entering this area. Said area may remain for temporary pedestrian use between phases 1 and 2.
- Public sidewalks adjacent to the site shall be replaces for ADA compliance in a phased approach in conjunction with the proposed phases of redevelopment.
- 6. Construction traffic shall be limited to a route identified by the Public Services Department.
- 7. The applicant shall comply with all standard conditions as listed in Exhibit B.

Respectfully submitted,		
Tom Feiner	Allen Klippel	

EXHIBIT A Subcommittee Meeting Attendees July 28, 2020

Subcommittee Members in attendance:

Allen Klippel Tom Feiner

Oth	er attendees:		
	P&Z Subcommittee Meeting Project:	PZ-30-26	
	Date:	7/38/30 mous	
	Location:	Zuom	d
	Name	Organization	
	Chris Krueger	Applicant Rep Applicant Rep Applicant Rep Applicant	_
	Chris Krueger Dave Welton	Applicant Rep	_
	Helen Lee	Applicant lep	_
	Kathy McCovire Laura Cerutti-Michelman	Applicant Rep	_
	Laura Cerutti-Michelman	Applicant	_
			_
			_
			_
			_
2			_
K			_
			_
			_
			_

EXHIBIT B STANDARD CONDITIONS

- 1. A performance guarantee in the form of a cash deposit or letter of credit in an amount approved by the Public Services Department and an administrative fee (10% of the first \$10,000 and 2% of the remaining balance of the performance guarantee) shall be submitted prior to the issuance of a foundation letter or building permit for each phase to insure the completion of the proposed improvements, utilities and landscaping; to replace public improvements damaged by construction activities (sidewalks, curbs, etc.); and to guarantee significant trees designated to be saved. The letter of credit shall be in effect for a minimum of two years and may be extended in minimum six-month intervals as approved by the Department of Public Services. The Letter of Credit shall be drawn from a St. Louis area bank.
- Storm water management plans shall be submitted to Metropolitan Sewer District (MSD) and
 City for review and approval <u>prior to the issuance of a grading, foundation or building permit.</u>
 Storm water greater than one c.f.s. shall not be directed across the public sidewalk or driveway entrances.
- Sanitary sewer plan shall be approved by MSD <u>prior to the issuance of a foundation letter or</u> building permit.
- Parking lot entrances shall be 7" thick concrete and ADA compliant.
- 5. The water system shall meet the requirements of the Kirkwood Fire and Water Departments. The Fire Department shall approve the water flow for the project. If satisfactory water flow is not available from the existing water system in accordance with City policy, the applicant shall install the necessary mains and accessories.
- If applicable, a grading permit shall be obtained from the Public Services Department in accordance with the Kirkwood Code of Ordinances prior to any grading on the site. The grading permit shall include a grading plan in accordance with the Code of Ordinances.
- 7. Erosion and sediment control devices shall be sufficient to protect all off-site property from siltation and shall be installed prior to beginning of any grading or construction. The siltation control measures shall be installed and approved by the Public Services Department prior to issuance of a building permit. These devices shall be maintained during the construction activities.
- 8. During excavation and construction activities, the area of the site that is disturbed for this project shall be fully enclosed by a 6-foot high chain link fence to prevent the entry of unauthorized persons. The gate for the fence shall be locked during non-working hours.
- No parking of construction trailers, material storage, equipment storage or construction equipment is authorized on the public streets at any time.
- All rooftop equipment, air-conditioning units and mechanical equipment shall be completely screened from view of adjoining properties and public right-of-way.
- The Architectural Review Board shall approve all signs and building architecture prior to the issuance of any building permits.

July 21, 2020

Jonathan D. Raiche
Planning & Development Services Director
139 South Kirkwood Road
Kirkwood, Missouri 63122-4303

Mr. Raiche,

Please see responses to your comments below.

General Comments/Site Plan



1. Note, because there is a significant delay proposed for construction of Phase 2, all permit submittal s will be reviewed according to the applicable building/fire codes effective at the time of the permit submission. The potential P&Z Commission and City Council approval of a phased site plan does not preclude future building/fire code evaluation. If the building/fire code dictate major changes to the site plan, it may be required to go back to the P&Z Commission and City Council for review as an amended plan.

Response: Noted.

- 2. Based on the information submitted, building code would permit a maximum occupancy of 278 in all classrooms that would exist at the conclusion of both phases. We understand that Villa Di Maria only wishes to have a total enrollment of a maximum of 180 students. The 2017 traffic assessment provided assumed that this level of enrollment would be maintained. Based on concern for potential traffic hazards during pick-up/drop-off times and the potential for increased traffic hazards, Staff will recommend that the total enrollment be subject to a maximum of 180 students as a condition of site plan and occupancy permit approval. .
 Response:A note has been added to SDP1.0 indicating that the maximum enrolment will be 180 students and the maximum full time staff will be 20.
- Include the maximum proposed building height on the cover sheet. Note, the maximum permitted is 35' and 2.5 stories and all structures must comply.
 Response: The primary building is 22'-0" high. The administration building is 25'-0" high. See revised building data on sheet T0.0.
- 4. Section 1000.6 requires a minimum of 1 bicycle rack for this site. All racks must meet the design and placement requirements in 1000.6 (4),(5), and (6). Show the required bicycle rack on the site plan. Due to the likelihood for increased bicycle usage related to school usage, Staff recommends providing more racks than required by code.

Response: 2 bike racks are shown northwest of the parking lot. See 1 additional bicycle rack on sheet SDP1.0.

- 13. Trees for building additions are not required since the "New Development" landscape requirements are being applied to the redevelopment. These additional trees may be planted, but Staff recommends that only required trees be included on the formal landscape plan. Response: Per reviewer's recommendation, additional trees surrounding the administration building have been removed. See revised plan on sheet L200.
- 14. Where parking lot perimeter trees overlap with required street frontage trees, only street frontage trees are required. Staff recommends that only required trees be included on the formal landscape plan and that the "duplicate" parking lot trees be removed. Response: Per reviewer's recommendation, additional trees have been removed. See revised plan on sheet L200.
- 15. Twenty-five street trees are required along street frontages for this project, but only nineteen (including two existing trees) are provided of acceptable street tree species/sizes and located along a street frontage. Revise the plan to include the additional required street frontage trees. Response: Revised tree types to include more canopy trees along street frontages. See revised plan on sheet L200.
- 16. Per section 1020.8(4), canopy trees are required at the ends of all parking rows. Three additional canopy trees are required in the three proposed islands along Belva Avenue. Revise the plan to include these required trees.
 Response: Trees at the ends of parking rows added to the plan. See revised plan on

Response: Trees at the ends of parking rows added to the plan. See revised plan or sheet L200.

Lighting Plan

Note, an as-built lighting plan is required per Section 1040.4(9).
 Response: Noted.

Fire Department Comments

- 18. Identify, on the site plan, the 3 closest fire hydrants and provide distances to each. Response:Phase 1 and Phase 2 plans revised to show the 3 closest fire hydrants. Fire hydrants are 201'-0",83'-0", 75'-0" from the primary classroom building, and 238'-0", 209'-0",143'-0" from the administration building. See revised plan on sheets SDP1.1 and SDP1.2.
- Provide fire hydrant flow testing data.
 Response: Fire hydrant flow testing datawill be completed with the construction documents and submitted before a permit will be issued.
- Identify and detail the current fire apparatus road running from Simmons to the elementary school building.

Response: Fire lane, North of the primary building, noted on plan on sheet SDP1.0.

21. Fire lanes (no parking or stopping) to be located and detailed on site plan.

Response: Fire lane, North of the primary building, noted on plan on sheet SDP1.0.

22. Design occupant load for new buildings could significantly increase the current occupant load of the school complex and complicate traffic and access to the campus during drop off and pick up times.

Response: A note has been added to SDP1.0 indicating that the maximum enrolment will be 180 students and the maximum full time staff will be 20.

Building Department Comments

- Occupant load limit to rooms; to be reflected on the occupancy permit.
 Response: Noted.
- The buildings shall receive Architectural Review Board approval before a permit can be issued.
 Response: Noted.
- 25. The retaining wall at the street frontage (along Belva Ave.) may present a hazard to occupants and residents. A guard rail is recommended to protect anyone from falling off wall when walking in the yard area.

Response: There is an existing fence next to the retaining wall along Belva Avenue, which will be modified to meet guard rail standards. See additional notes on sheet SDP1.0.

Engineering Department Comments

- 26. Conceptual storm water management plans shall be submitted to Metropolitan St. Louis Sewer District (MSD) and City for review prior to City Council Approval.
 Response: Noted. MSD previously approved the master plan with the last construction project. These have been submitted to the city engineer for review.
- 27. Provide conceptual approval from Missouri Department of Transportation (MODOT). Response:Plans have not yet been submitted to MODOT, but will be if required. Since this project is not adjacent to MODOT Right of Way and the enrolment is capped, we don't feel it should be required. Please advise.
- 28. It is recommended that a note be added to Sheet SDP 1.2 that the total maximum number of students is 180 and the total maximum number of teacher/staff is 20 at the completion of Phase 2. If this is the case, the traffic assessment would not require an update.
 Response:A note has been added to SDP1.0 indicating that the maximum enrolment will be 180 students and the maximum full time staff will be 20.
- Remove and replace the non-ADA compliant sidewalk along the Simmons Frontage in front of Phase 1 Building with the Phase 1 construction.

Response: Non-ADA compliant sidewalk removal and replacement to be included in Phase 1 scope of workin addition to the sidewalk replacement previously shown in Phase 2. See revised plan on sheet SDP1.1.

 ADA Truncated domes shall only be used at intersections of public streets. Remove them from the plan at the entrance off of Simmons.

Response: Truncated domes have been removed from the plans.

- 31. A sanitary sewer plan shall be approved by MSD prior to the issuance of a building permit. Response: Per note 3 on sheet SDP1.0, MSD approval is required before the issuance of a construction permit.
- 32. A grading permit shall be obtained from the Public Services Department in accordance with the Kirkwood Code of Ordinances prior to any grading onsite. The grading permit shall include a grading plan and storm water pollution prevention plan in accordance with the Code of Ordinances.

Response: Noted.

 A land disturbance permit will be requires from the Missouri Department of Natural Resources for any land disturbance greater than 1 acre.

Response: Noted.

34. If this petition is approved a performance guarantee, in an amount to be determined by the Public Services Department, and an administrative fee shall be submitted to the City within 6 months of approval and prior to the issuance of a permit to ensure the completion of the parking lot, driveway entrance, walks, fencing, utilities, and landscaping; to replace public improvements damaged by construction activities (sidewalks, curbs, etc.); and to guarantee significant trees designated to be saved.

Response: Noted.

35. Construction traffic will be limited to only one route, as chosen by the City prior to the issuance of a grading permit or building permit. The development will be responsible for the proper temporary construction signage to design the route.

Response: Noted.

Hen of the

Sincerely


Helen Lee Principal


TAO + LEE Associates

Phased Development Plan

VILLA DI MARIA MONTESSORI SCHOOL

1280 Simmons Avenue Kirkwood, MO 63122





TAO LEE



Constructs to which they are attack.
We do do not requestably for after described property by afters existing to no behavior in a sense for property.

ACCHRECT
TAO+LEE ASSOCIATES
411 N. 10th St. Suito 402
SI Louis, NO 53101
Tel: 314.446.0085

Structural Engineer Frontenac Engineering 2725 Subar Bird 81 Louis, MO 69149 Tot. 314,844,2200 www.fe.st.com

Civil Engine Frontenac Engineering 2725 Suton Blvd St. Louis, NO 63148 Tel: 314,544,2200 www.fe-st.com

Landscape Architect
DG2 Design
4335 ND - 169, Suite 167
Eursha, MC 53025
Tal: 536 549,9607
Wew.dg2dseign.com
General Contractor

BSI Constructors 6767 Southwest Ave 51. Louis, NO 63143 Tet 314.761.7620 www.bast.com

> Phased Development Plan VILLA DI MARIA 1280 Simmons Avenue Kirkwood, MO 63122

03/27/2020 PLANNING & ZONING

Revisio

COVER PAGE

T0.0

Sheet No.

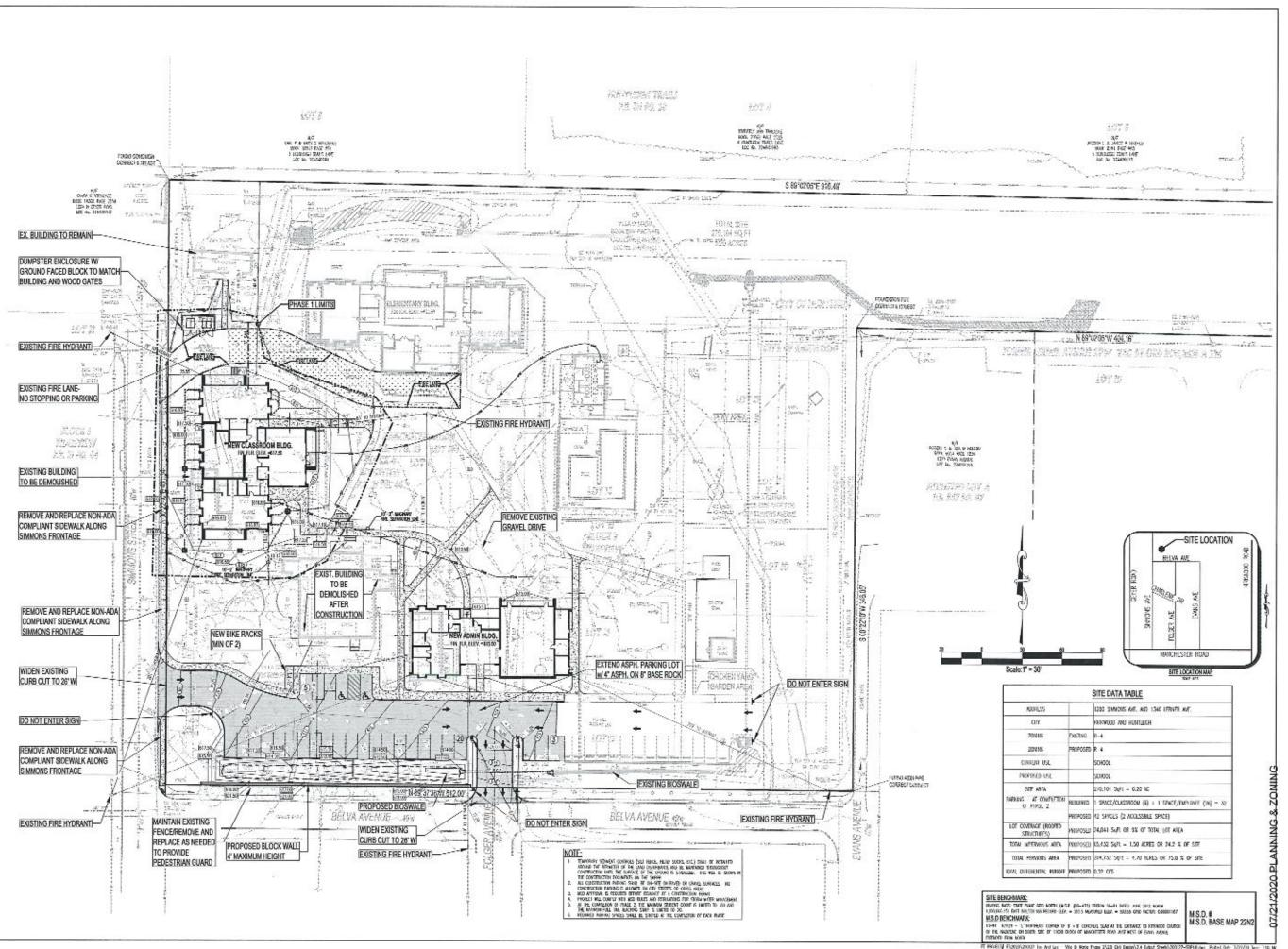
Project No. 672-07

Date: 03/27/2020

Drawn By:

e s

e





Architect

TAO+LEE ASSOCIATES

Structural Engineer

Frontenac Engineering 2725 Suffon Blvd 8L Louis, MD 63143 Tel. 314.844 2200

CMI Engineer

Frontenac Engineering

Landscape Architect DG2 Design 4365 MO - 109, Suite 102

Fureka, MO 63025 Tel: 636 549,9007 General Contractor

HSI Constructors 6767 Soutwest Ave 51 Louis, MO 63143 Tet 314 761 7620

Project:
Phased Development Plan
VILLA DI MARIA
1280 Simmons Avenue
Kirkwood, MO 63122

307/70 - PLANNING & ZONING

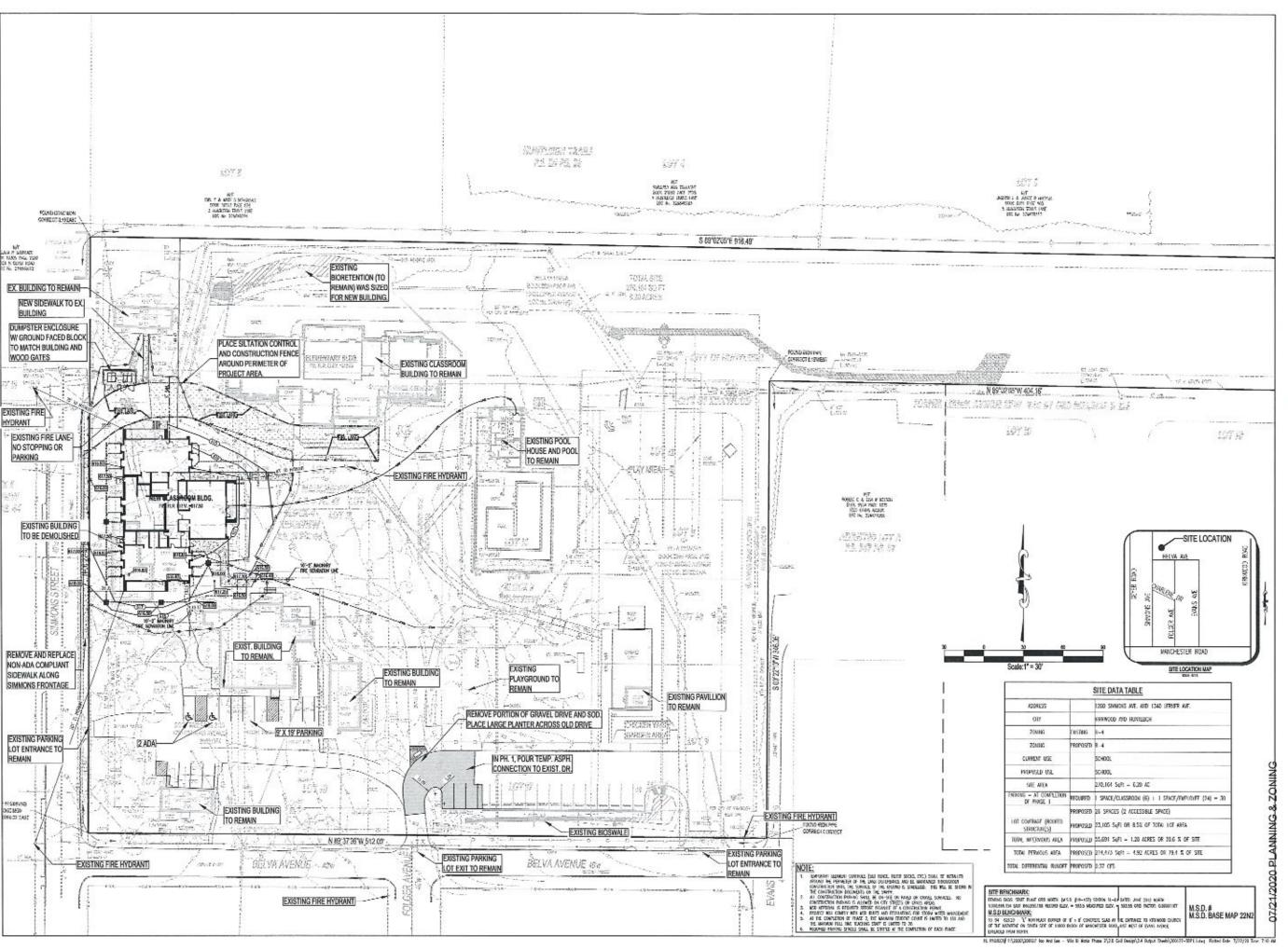
SITE DEVELOPMENT PLAN

Dwg Title:

SDP1.0

Sheet No.

Project No. 672-07 Date: 05/12/2020 Drawn By:



TAO LEE

associates



DOMESTIC STREET

OCCUPATED WITH THE WAS ATURED.

THE DECEMBER REQUIRED TO US OF COLUMN PARTY OF THE PROPERTY OF

Architect

TAO+LEE ASSOCIATES 411 N 10th St, Suite 402 St Louis, NO (3)101 Tai: 314 445 0005 www.boles.com

Structural Engineering Frontenac Engineering 2725 Sutton Brid St. Lovis, MO 69143 Tel: 314,644,200 www.fe-st.com

Civil Engineer
Frontenac Engineering
2725 Sutton Blvd
St Lovis, MO 63143
The 314 644 2009
www.fest.com

Landscape Architect
DG2 Design
488 NO - 100, Sulss 100
Lunds, NO 83025
Int. 638 349 3007
www.dg2theign.com
General Contractor

BSI Constructors 6787 Southwell Ave St Louis, MO 63143 Tel. 314.781.7820

Phased Development Plan VILLA DI MARIA 1280 Simmons Avenue Kirkwood, MO 63122

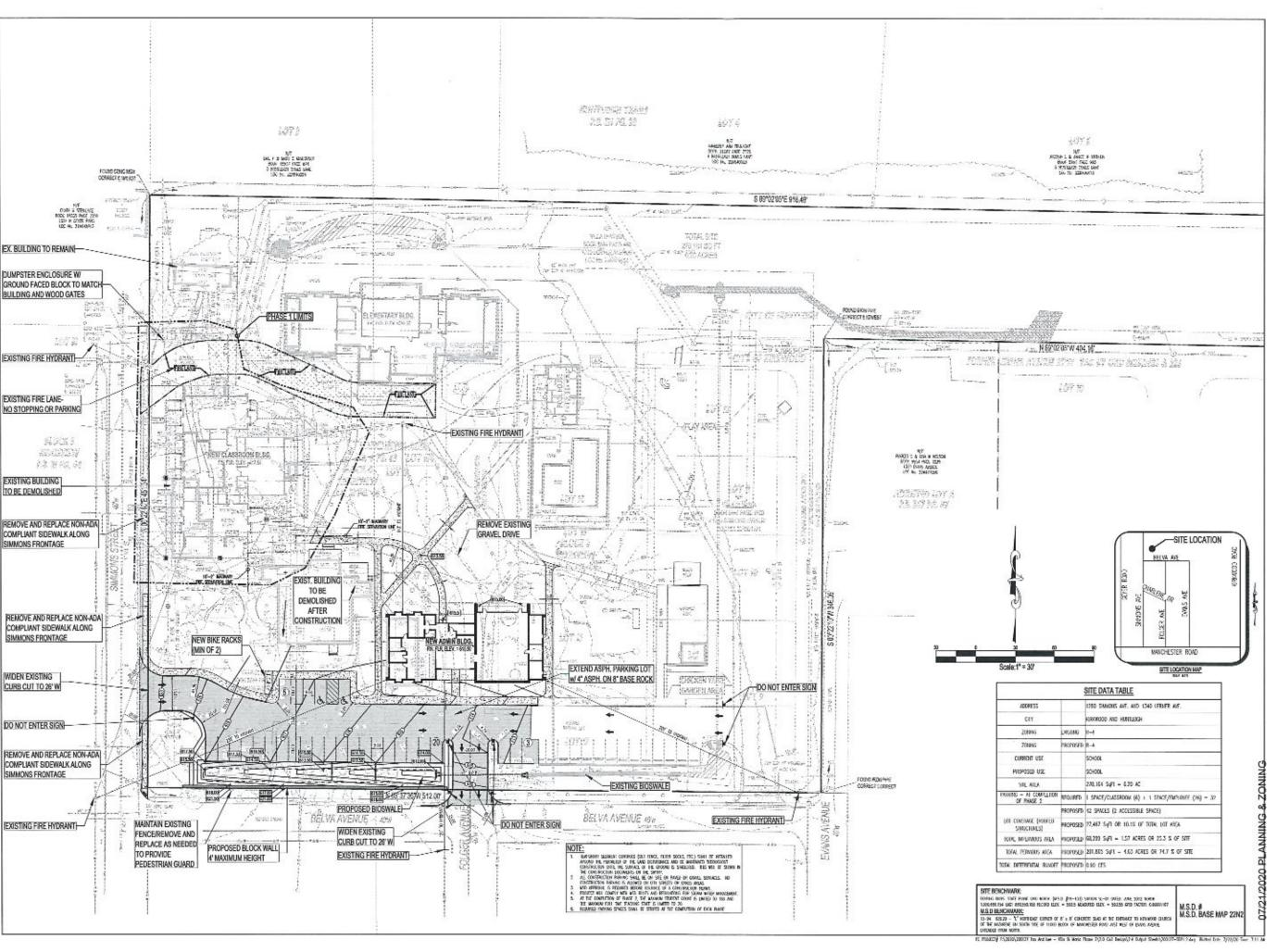
\$2720 = PLANNING & 20NING

Revisions:

SITE DEVELOPMENT PLAN - PHASE 1

Dwg Title:

SDP1.1





associates

Architect

TAO+LEE ASSOCIATES 411 N 10th St, Suite 400 St Louis, MO 63101 Tel: 314 446 0035

Structural Engineer

Frontensc Engineering 2725 Sultan Blvd St Louis, NO 63143 Tet 314,644 2200 www.fe-stl.com Civil Engineer

Frontenac Engineering 2725 Sutton Blvd St. Louis, MO 69143 Tel: 314,644 2200 www.fe-ett.com

Landscape Architect DG2 Design 439: MO - 109, Suria 107 Luralia, MO 63025 1at: 638-649,0007 www.dg2deagr.com General Contractor

BSI Constructors 6767 Southwest Ave 8t Louis, MD 63143 Tel. 314.781,9820 www.bsist.com

Phased Development Plan VILLA DI MARIA 1280 Simmons Avenue Kirkwood, MO 63122

3/27/20 = PLANNING & ZONING

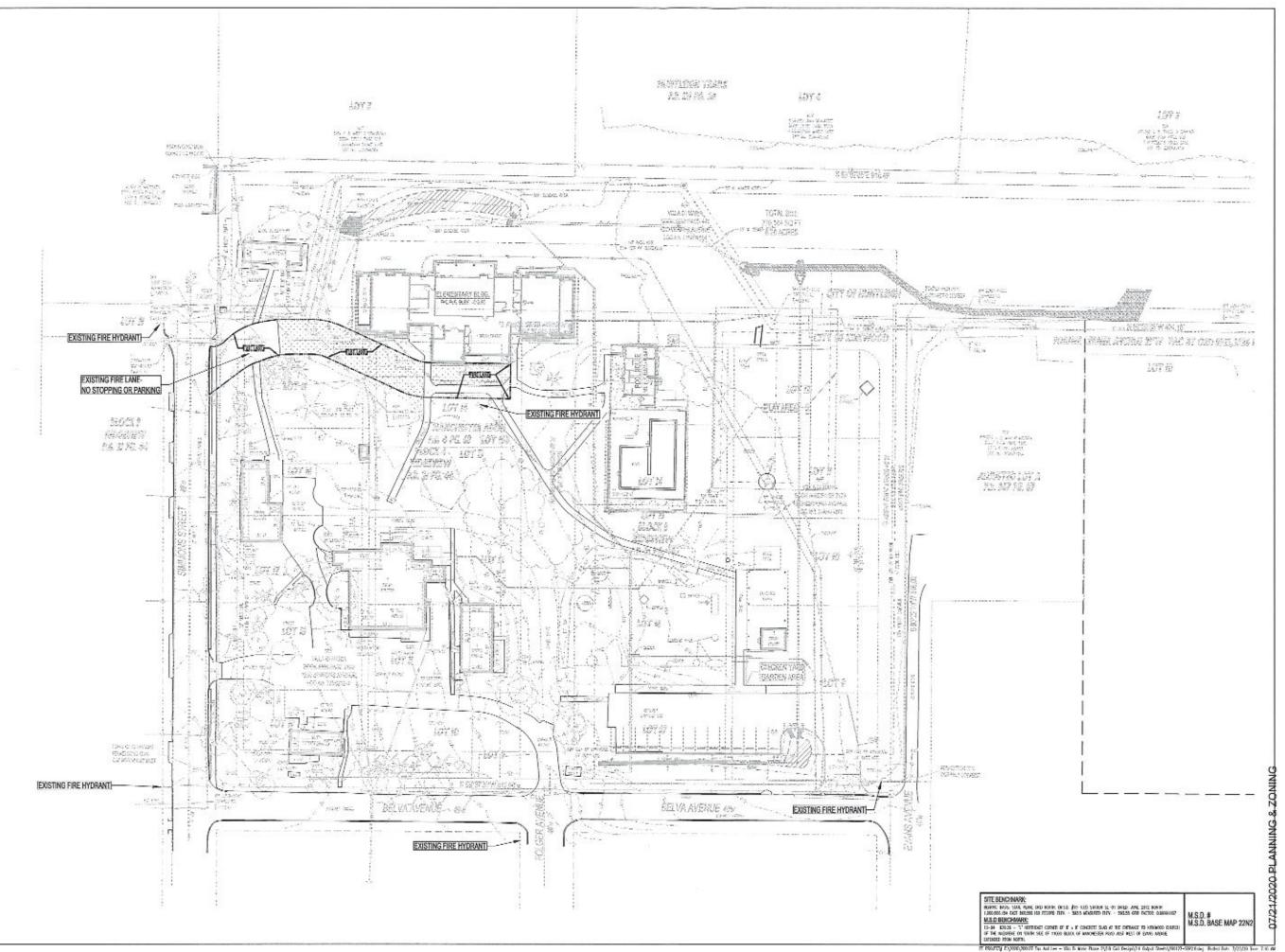
Revisions:

SITE DEVELOPMENT PLAN - PHASE 2

Dwg Title:

SDP1.2

Sheet No. Project No. 672-07 05/12/2020 Date: Drawn By: Scale:



associates



Architect

TACHLEE ASSOCIATES 411 N 10th St Suite 402 St Louis, MO G3101 Tel: 314 445 0005 www.bolee.com

Structural Engineer Frontenac Engineering 2725 Suton Bhd 8L Louis, MO 65143 Tel: 314,644,2200 www.fr-stloom

Civil Engineer Frontenac Engineering 2726 Sutum Blvd St Louis, MO 63143 Tel: 314,644,2200 www.fb-cticom Landscape Architect

DG2 Design 43th NO - 105, Subs 107 Euriks, NO 63005 Tel: 635-440,0007 www.dg2design.com General Contractor

BSI Constructors 8757 Southwest Ave 82 Louis, MO 63143 1et: 314.751.7820 www.baseLoon

Project
Phased Development Plan
VILLA DI MARIA
1280 Simmons Avenue
Kirkwood, MO 63122

3/27/30 - PLANNING & ZOMING

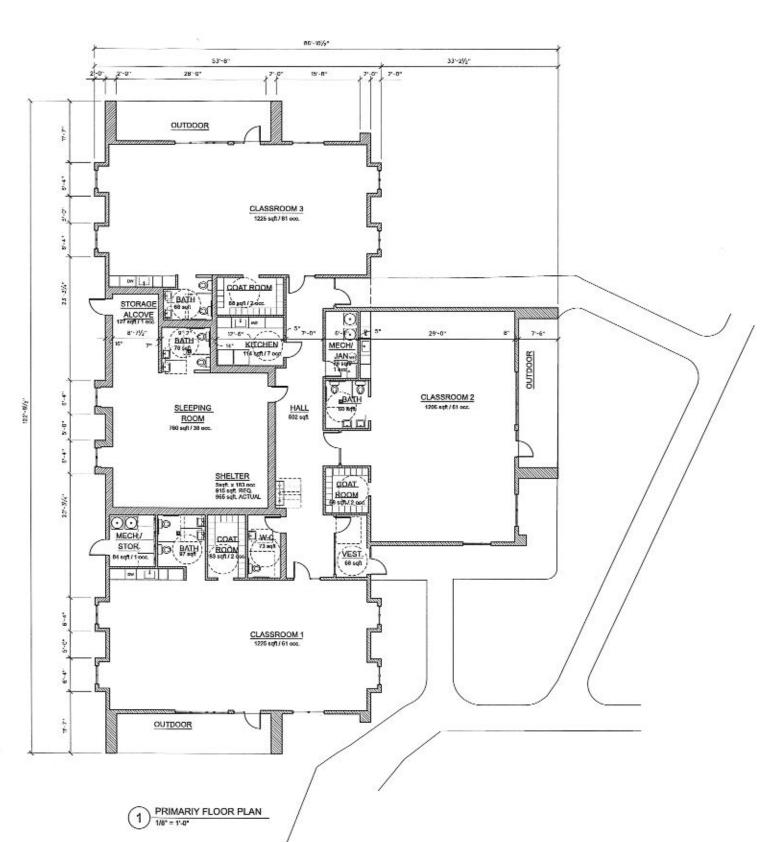
EXISTING SITE SURVEY

Dwg Title:

SDP2.0

Sheet No. Project No. 672-07 05/12/2020 Date: Drawn By: 1" = 30"

		86 83				



TOTAL AREA 6776 sqft / 237 occ. TAO LEE

associates



The And Visition Stad application by in the description is which in your effect. We discribe repromisibly to one shousens property by stress might to be into could to be used the stress property.

Architect

TAO+LEE ASSOCIATES
411 N. 10th 8t, 8ute 402
81 Louis, MO 83101
Tel: \$14.448.885

Structural Engineering Frontenac Engineering 2725 Sutton Blvd St. Loute, MD 63143 Tal: 314,544,2200 www.fe-ef.com

Civil Engineer
Frontenac Engineering
2725 Saton Blvd
St. Louis, MD 63143
Tal: 3148442800
www.le-el.com

Landscape Architect
DG2 Design
436 No. 146, Sults 102
Eureka, MO 68/65
Tel: 636/64/9007
www.4g04e/gn.com
General Contractor

General Contr BSI Constructors 6767 Southwost Ave St Louis, NO 63143 Tel: 314,791,7820 www.beleti.com

Project:
Phased Development Plan
VILLA DI MARIA
1280 Simmons Avenue
Kirkwood, MO 63122

03/27/2020 PLANNING & ZONING

Revisions:

PRIMARY BUILDING FLOOR PLAN

Dwg Title:

07/21/2020 PLANNING & ZONING

A1.0

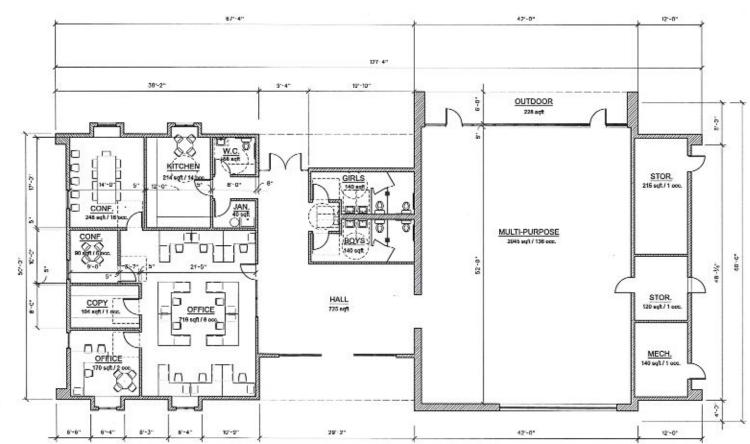
Sheet No. 672-07

Date: 03/27/2020

Drawn By:

Scale:

92 36		



TOTAL AREA 5700 sqft / 186 occ.

ADMIN FLOOR PLAN

TAO LEE



The Architectural Blast applies only to the description is which they are effect.
We disclaim supersability for allow description property by others practing to or interned as a level for the project.

Convolute 2000 TADM IPP Assessment for.

Architect

TAO+LEE ASSOCIATES 411 N. 10th 8t. 8uto 402 8t Louis, NO 69101 Tot: 314.446.0885 www.tables.com

Structural Engineer
Frontenae Engineering
2725 Setion Blvd
61. Louis, MO 63143
Tel: 314.944 42300
www.fe-st.com

Civil Engineer Frontenac Engineering 2725 Saton Blvd 8L Losis, MD 83143 Tel: 314.844.2300 www.fe-st.com

Landscape Architect
DG2 Design
486 Mo. 109, Suito 102
Eureka, Mo 63056
Tel: 635,548 6007
www.dg2design.com
General Contractor

General Contro BSI Constructors 6767 Southwest Ave St. Leuis, MO 63143 Tei; 314, 795,7920 www.bsidi.com

Project:
Phased Development Plan
VILLA DI MARIA
1280 Simmons Avenue
Kirkwood, MO 63122

03/27/2020 PLANNING & ZONING

Revisions

ADMINISTRATION BUILDING FLOOR PLAN

Dwg Title:

07/21/2020 PLANNING & ZONING

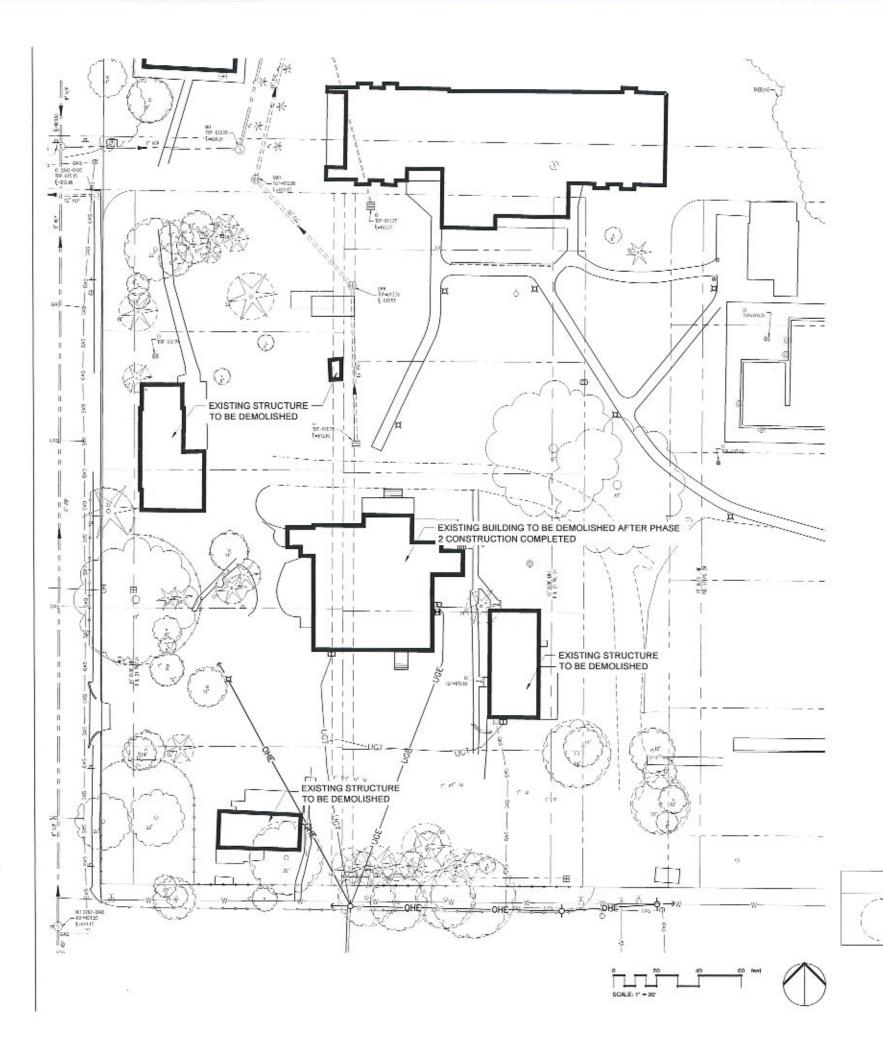
A1.1

Sheet No.

Project No. 672-07

Date: 03/27/2020

Drawn By:



EXISTING CONDITIONS + DEMO NOTES:

- 1. Contractor shall stake clearing limits to coordinate the locations for tree protection measures and tree protection fencing installation.

 2. Contractor shall build and maintain temporary fences of brightly colored plastic tree protection.
- fencing and signage so that construction workers can clearly see zones from where equipment must be kept clear. Signage will indicate "DO NOT ENTER", "DO NOT REMOVE", or other messages that communicate the importance of the tree protection fencing. Tree protection fence must be maintained at all times. It cannot be removed at any time during the construction. Upon completion of construction, all barriers, fencing and debris shall be removed from the site by the Contractor
- 3. No clearing or grading shall begin in any area of construction site where tree preservation
- measures have not been completed.

 No construction equipment can be operated within tree protection zone (TPZ) of the trees that are to be protected. Access to fenced preservation areas by construction equipment, materials or individuals that may cause harm to protected trees is prohibited. Contractor will be prohibited from cutting into tree's roots, compacting the soil over roots, or changing the ground level around the tree during construction. Root pruning, a tree protection
- measure, must be completed by qualified experts (forester or arborist) prior to any construction.

 Attachment of any signage or fencing to any tree is strictly prohibited.

 See L100 for Tree Protection Plan.

 See L200 for proposed Landscape Plan.

 See Civil Drawings for locations of underground utilities.

associates



Architect TAO+LEE ASSOCIATES 411 N 10th St Suite 402 St Louis, NO 63101 Tet: 314 445 0005 www.bolee.com

Structural Engineer Frontenac Engineering 2725 Suton Blvd 8t Louis, MO 63143 Tet 314,644,2200

www.fe-st.com Civil Engineer Frontenac Engineering 2726 Sutten Blvd 31 Louis, MO 63143 Tet 314,644,2200 www.fr-ct.com

Landscape Architect DG2 Design 4355 MG - 109, Suite 102 Eureks, MD 63025 Tel: 636.540.0007 svwi.dg26esign.com

General Contractor BSI Constructors 5767 Southwart Ave 51 Louis, MO 63143 Tel: 314.761.7620 www.bast.com

VILLA DI MARIA 1280 Simmons Avenue Kirkwood, MO 63122

Revisions:

EXISTING CONDITIONS AND **DEMO PLAN**

Dwg Title:

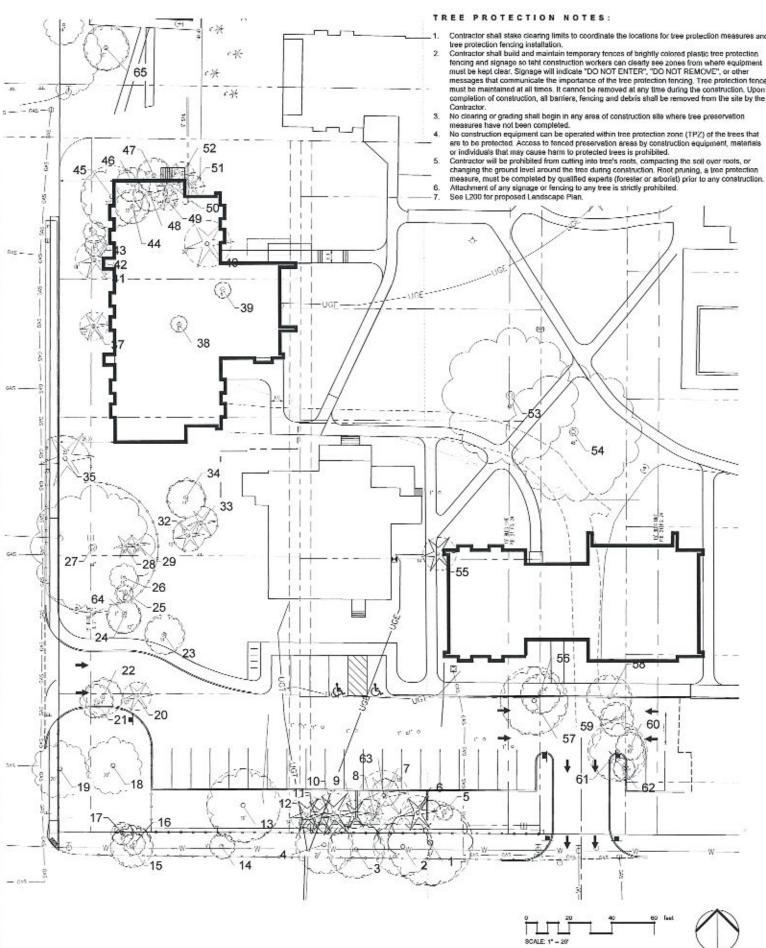
L000

Sheet No.

Project No. 672-07 Date: 07/21/2020 Drawn By:

LEGEND

TREE TO BE REMOVED SEE TREE CHART ON L100



TREE ID	CAL(DBH)	SCIENTIFIC NAME	COMMON NAME	TO BE REMOVED	SIGNIFICANT TREE	NOTES
1	2'-6"	Robinie pseudoacacle	Black Locust	Yes	No	Vines, irr. root flare
2	1'-8"	Robinia pseudoscacia	Black Locust	Yes	No No	Time, in the met
3	1'-8"	Robinia pseudoacacia		010000	No	Lean, missing section
			Black Locust	Yes	10000	
4	1'-8" 0'-6"	Robinia pseudoececia	Black Locust	Yes	No	Conks
5	70000	Robinia pseudoscacia	Black Locust	Yes	No	
6	1'-2"	Juniperus virginiana	Red Cedar	Yes	Yes	
7	0'-10"	Robinia psaudoacacia	Black Locust	Yes	No	Understory
8	0/-8"	Juniperus virginiana	Red Cedar	Yes	Yes	
9	11-0*	Juniperus virginiana	Red Ceder	Yes	Yes	Multiple tops
10	1'-6"	Juniperus virginiana	Red Cedar	Yes	Yes	
11	1'-2"	Juniperus virginiana	Red Cedar	Yes	Yes	
12	1'-2"	Juniperus virginiana	Red Ceder	Yes	Yes	
13	2'-2"	Robinia pseudoacacia	Black Locust	Yes	No	
14	0'-9"	Acer saccharinum	Silver Maple	Yes	No	Basal wounds
15	1'-3"	Ulmus pumila	Siberian Elm	Yes	Yes	Lean, girdled roots
16	0'-8"	Fraxinus pennsylvanica	Green Ash	Yes	No	-
17	0'-8"	Fraxinus pennsylvanica	Green Ash	Yes	No	
18	1'-8"	Juglans nigra	Black Walnut	No	No	Declining top, sprouts
19	1'-8"	Quercus velutina	Black Oak/red oak?	No	Yes	Root constriction
20	1'-0"	Grand Parallia	Pine Pine	Yes	Yes	noo oniogiogoti
	1'-0"	funfane nin-				Darlinian tine
21	1'-2"	Juglans nigra	Black Walnut	Yes	No	Declining tips
22	1-2	Jugians nigra	Black Walnut	Yes	No	
23			Elm/Walnut?	Yes	No	Dead
24	1'-0"	Prunus serofine	Black Cherry	No	Yes	Declining tops
25	0'-6"		Walnut	Yes	No	Bad condition
26	0'-10"		Elm	No	Yes	Understory, dead tips
27	3.8.	Quercus imbricaria	Shingle Oak	No	No	Declining top
28	0'-10"	Juniperus virginiana	Red Cedar	No	Yes	Cracked base
29	0-10*	Juniperus virginiana	Red Ceder	No	Yes	
30	2'-0"	XXX	XXX	XXX	XXX	Not Exist
31	2'-0"	XXX	XXX	XXX	XXX	Not Exist
32	1'-0"	Juniperus virginiana	Red Ceder	No	Yes	Bifurcated
33	1'-0"	Juniperus virginiana	Red Cedar	No	Yes	V100000000000
34	1'-2"	Unknown	Unknown	No	Yes	
35	1'-10"	Pinus sylvestris	Scots Pine	No	Yes	Dead wood, thin
36	15-4"	XXX	XXX	XXX	xxx	Not Exist
37	1'-0"	Juniperus virginiana	Red Cedar	Yes	Yes	Irr. taper
38	0'-6"	Unknown	Unknown	Yes	No	
39	0'-6"	Unknown	Unknown	Yes	No	
40	1"-8"	Unknown	Unknown	Yes	Yes	
41	1'-2"	Juniperus virginiana	Red Cedar	Yes	Yes	Vines, one-sided
42	0'-8"	Juniperus virginiena	Red Ceder	Yes	No	Dead
43	0'-8"	Juniperus virginiana	Red Cedar	Yes	No	Large wounds
44	1'-0"	Juniperus virginiana		Yes	informace.	Large woulds
	1'-10"		Red Cedar	100	Yes	min in a second
40	1'-0"	Juniperus virginiana	Red Cedar	Yes	Yes	Bifurcated
46	17/450	Juniperus virginiana	Red Cedar	Yes	Yes	
47	1'-0"	Juniperus virginiana	Red Cedar	Yes	Yes	
48	1'-0"	Juniperus virginiana	Red Cedar	Yes	Yes	722 15 15 15 15 15
49	0/-8"	Juniperus virginiana	Red Cedar	Yes	Yes	Heavy lean
50	0'-10"	Juniperus virginiana	Red Cedar	Yes	Yes	
51	0'-10"	Juniperus virginiana	Red Cedar	Yes	No	Large wounds
52	0'-10"	Juniperus virginiene	Red Cedar	Yes	No	Lerge wound
53	4'-0"	Quercus palustris	Pin Oak	No	No	
54	4'-0"	Quercus palustris	Pin Oak	No	No	
55	1'-2"	Unknown	Unknown	Yes	Yes	Too close to new building
56	1'-2"	Acer negundo	Box Elder	Yes	No	Stunted, understory
57	2'-0"	Morus rubra	Red Mulberry	Yes	No	Large basal wound
58	1'-4"	Robinia pseudoacacia	Black Locust	Yes	No	Conks, girdled roots
59	1'-0"	Robinia pseudoscacia	Bleck Locust	Yes	No	
60	0'-10"	Acer negundo	Box Elder	Yes	No	
61	1'-8"	Ulmus pumila	Siberian Elm	Yes	Yes	
62	0'-8"	Acer negundo	Box Elder	Yes	No	Wet wood
	1'-6"	Pinus nigra				Dead wood, thin
67	1.0	r muo myra	Austrian Pine	Yes	Yes	Dead wood, Infi
63 64	0'-1"	Unknown	Unknown	Yes	No	

TREE REMOVAL PERCENTAGE
TOTAL # OF EXISTING TREES
TOTAL # OF TREES TO BE REMOVED
TOTAL % OF TREE REMOVAL

77.42%



The Architectural Contagolics only to the documents of which may are efficient the document proposation for time documents proposed by of ear making to or interest to be available from pages 2000 VACA Associates, inc.

Architect

TAO+LEE ASSOCIATES 411 N. 10th St Suite 402 St Louis, MO 63101 Tel: 314 446 0803 www.taolee.com

Structural Engineer Frontenac Engineering 2726 Suton Biol St. Louis, MO 63143 Tet: 314,644,200 www.fe-st.com

Civil Engineering Frontenac Engineering 2725 Suton Bivd St. Louis, MO 63143 Tel: 314-544 2200 www.fe-45 com

Landscape Architect
DG2 Design
4355 MD - 100, Subs 102
Euroba, MO 63055
1at. 835-34,0007
General Contractor

BSI Constructors 6/8/ Sectional Ave 8L Louis, NO 69148 Tel: 914.781.7820 www.bsist.com

> VILLA DI MARIA 1280 Simmons Avenue Kirkwood, MO 63122

07/21/2020

Revisions:

TREE PROTECTION PLAN

Dwg Title:

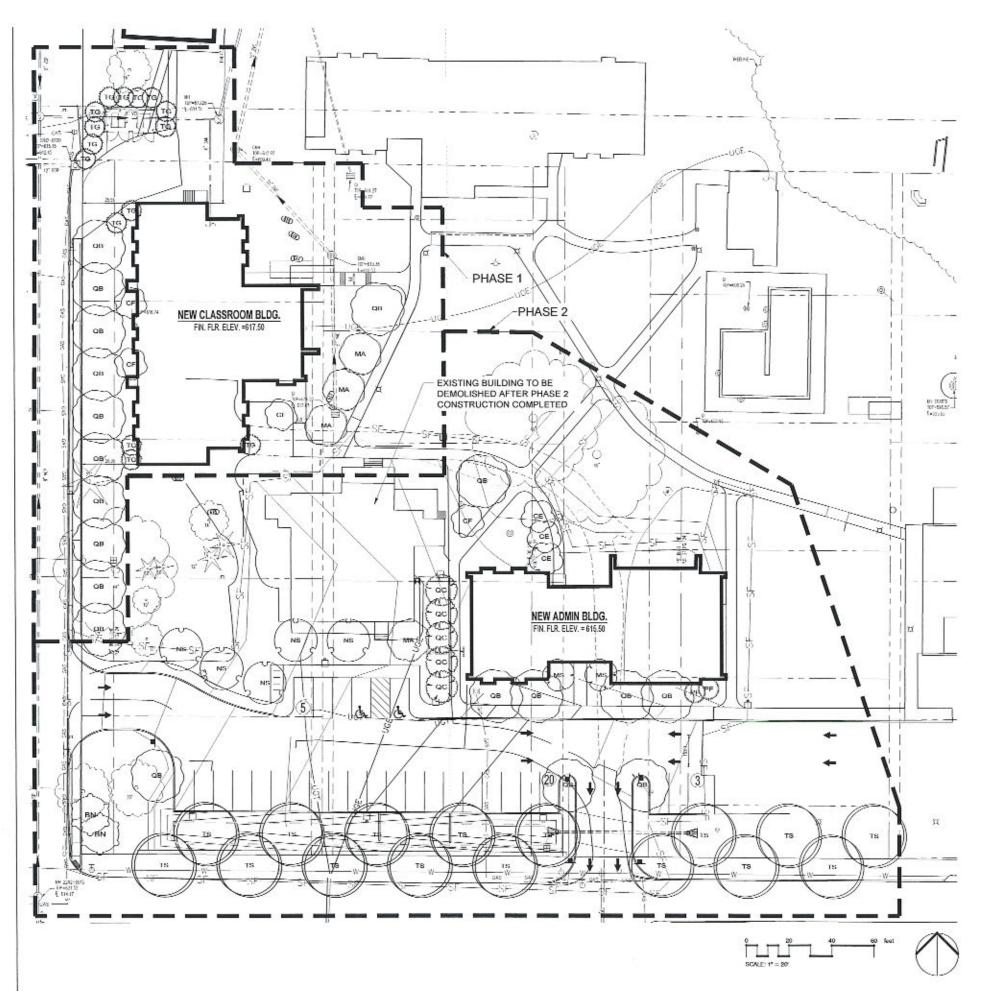
Drawn By:

L100

 Sheet No.
 672-07

 Date:
 07/21/2020

07/21/2020 PLANNING & ZONING





TREE PLANTING REQUIREMEN	T CALCULATIONS
Provide (1) Canopy Tree per 25 feet of Street Frontag	
TOTAL STREET FRONTAGE = 615 feet	
TOTAL # OF CANOPY TREES REQUIRED = 25	
TOTAL # OF EXISTING STREET TREES TO COUNT =	2
TOTAL # OF NEW STREET TREES PROVIDED = 23	
Provide (1) Canopy Tree per 25 feet of New Parking L TOTAL LF OF SITE AREA PERIMETER (NOT INCLUDE	territoria de Madria Laborita de Car
TOTAL UF OF SITE AREA PERIMETER (NOT INCLUDE	D STREET PRONTAGE)= 340 LP
TOTAL # OF TREES DESCRIPED - 44	
TOTAL # OF TREES REQUIRED = 14 TOTAL # OF EXISTING TREES TO COUNT = 1	





Architect

TAO+LEE ASSOCIATES 411 N. 10th St. Suite 402 St.Louis, MO 63101 Tet. 314.446.0885 www.trolee.com

Structural Engineer Frontenac Engineering 2/25 Sulton Slvd St. Love, MO 63143 Tel. 314.844.2200 www.fe-st.com

Civil Engineer Civil Engineering 2725 Sutton Blvd 8L Louis, MO 69149 Tel. 314,844,2200 www.fe-st.com

Landscape Architect DG2 Design 4365 MO - 109, Suite 102 Fureks, MD 03025 Tel: 030 549 9007 www.dg25esign.com General Contractor

BSI Constructors 6767 Southwest Ave St Louis, MO 63143 Tel: 314.761.7620 www.belef.com

VILLA DI MARIA 1280 Simmons Avenue Kirkwood, MO 63122

07/21/2020

Revisions:

TREE PLAN

Dwg Title:

L200

Sheet No. Project No. 672-07 07/21/2020 Drawn By:

& ZONING PLANNING





The Architecture Ceet applies only to the documents to which play are effect. The deadern reconnectify for other decuments proposed by others making to or interced to be and like the priging.

Architect

TAO+LEE ASSOCIATES
411 N 10th St Sarie 402
S1 Losts, MO G3101
Tel: 314 446 0005
www.bolee.com

Structural Engineer Frontenac Engineering 2726 Suton Blvd 81, Louis, NO 69148 Tet: 314,644,2200

www.fc-stl.com Civil Engineer Civil Engineering Prontenec Engineering 2725 Suton Blvd St Louis, MO 69143 Tel: 314 644 2700 www.fe-cticom

Landscape Architect DG2 Design 4385 MD - 109, Sufe 102 Euralea, MD 63075 Tel: 638 549 5007 www.dg2design.com

General Contractor BSI Constructors 5/67 Southwest Ave 81 Louis, MD 63/143 1et 314/91/920 evw.basil.com

VILLA DI MARIA 1280 Simmons Avenue Kirkwood, MO 63122

07/21/2020

Revisions:

UNDERSTORY PLAN

Dwg Title:

L201

Sheet No. Project No. 672-07 07/21/2020 Date: Drawn By:

07/21/2020 PLANNING & ZONING



Architect
TAO+LEE ASSOCIATES
411 N. 10th 8L Suite 402
8L Leuis, M0 89101
Tel. 314.448.0865
www.lanke.com Structural Engineer

Frontenac Engineering 2775 Sufen Blvd 5t Leuis, MD (51/43 Tel: 314/644/2200 www.fe-et.com

Civil Engineer Civil Engineering 9725 Setten Blvd St. Louis, MD 63143 Tel: 314 844 2200 www.fe-att.com

Landscape Architect Letroscope Architect
DG2 Design
495 Mo - 109, Suite 102
Eureka, Mo 63035
Tel: 636.549.607
www.dg2design.com
General Contractor

General Cont BSI Constructors 6767 Southwest Ave St. Louis, NO 69143 Tel: 314 791 7920 www.belefi.com

VILLA DI MARIA 1280 Simmons Avenue Kirkwood, MO 63122

07/21/2020

Revisions:

IRRIGATION PLAN

Dwg Title:

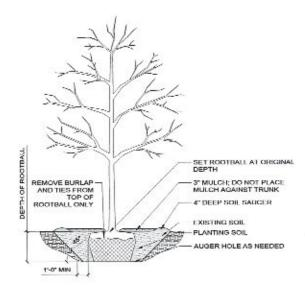
L202

Sheet No.

Project No. 672-07 Date: 07/21/2020 Drawn By:

07/21/2020 PLANNING & ZONING

		12		



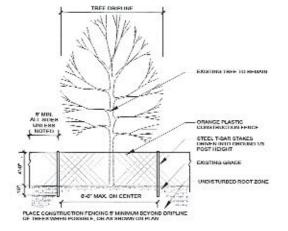
P CO BJC-DJCT-34

1	DECIDUOUS	TREE	PLANTING

LANT SPACING DIAGRAM	Spacing (*D*)	Row ("A")	Plants / Sq. Ft.
110)	15" o.c. 18" o.c.	13° 15.6°	.736 .512
0 0 0 0	24° p.c.	20.8	280
X X X X X	30° o.c.	26"	.185
MAN AND HOW	36" o.c. 48" o.c.	41.5"	.120
	60" 0.0.	52"	.048
0000			
PLANT CE	NTER		
3° MUI.CH 3	VIZ-		
	Zelli de constant	- SOIL M	X AS SPECIFIED
	12-07-07	- ROOT B	BALL: SET AT
豊豊原な計 は次数			AL DEPTH
+ # # - - -		PREPA	RED SUBGRADE
4 # # 4	20 10		
المرابع المراب		ASSESSED THE TO	
	SEE PLANT 8	CHEDULE F	OR SPACING
OTES:			

- PLANT QUANTITIES WERE DETERMINED BY MULTIPLYING AREA (8F) BY NUMBER OF PLANTS PER SEFOR REQUIRED SPACING.
- 2. SPACE PLANTS EQUALLY OR AS SHOWN ON PLANTING PLAN.
- 3. SEE PLANT SCHEDULE FOR PLANT QUANTITIES AND SPACING.

2	SHRUB + PERENNIAL PLANTING	
-	NIS	P-CO-INC-INCT-38



3)	TREE PROTECTION DETAIL	
3)	NT.S.	P-CO-BJC-BJCT-30





Architect

TAO+LEE ASSOCIATES
411 N 10th 5t, subv 402
5t Louis, MD 63101
Tel: 314 445.0505
www.bolee.com

Structural Engineer Frontenac Engineering 2725 Sutan Bhd 8L Lovis, MO 65143 Tel: 314,544,2300 www.fe.st.com

Civil Engineer Civil Engineering 2725 Sutton Blied St. Loris, WO 63443 Tel: 314,644,2200 www.fe-ct.com

Landscape Architect Landscape Architect
DG2 Design
438 Mo - 100 Sute 102
Eurata, Mo E005
141: 858402507
www.dg2tesign.com
General Contractor
BSI Constructors
8787 Southwest Ave
51: 100, 181, 180, 180
161: 314, 781, 7820
www.basil.com

VILLA DI MARIA 1280 Simmons Avenue Kirkwood, MO 63122

Revisions:

LANDSCAPE **DETAILS**

Dwg Title:

07/21/2020 PLANNING & ZONING


L800

Sheet No.

Project No. 672-07 Date: 07/21/2020 Drawn By:

07/21/2020

		Na.		



Statistics						
Description	Symbol	Avg	Max	Min	Max/Min	Avg/Min
BEYOND PROPERTY LINE	+	0.0 fc	0.3 fc	0.0 fc	N/A	N/A
ENTIRE SITE	+	1.0 fc	15.1 fc	0.0 fc	N/A	N/A
PATHWAYS - COMBINED		3.2 fc	13.1 fc	0.0 fc	N/A	N/A
PHASE 2 PARKING LOT	Ж	2.6 fc	9.2 fc	0.1 fc	92.0:1	26.0:1
PROPERTY LINE	+	0.1 fc	0.6 fc	0.0 fc	N/A	N/A





CHOOL

Š

ONTESSOURI

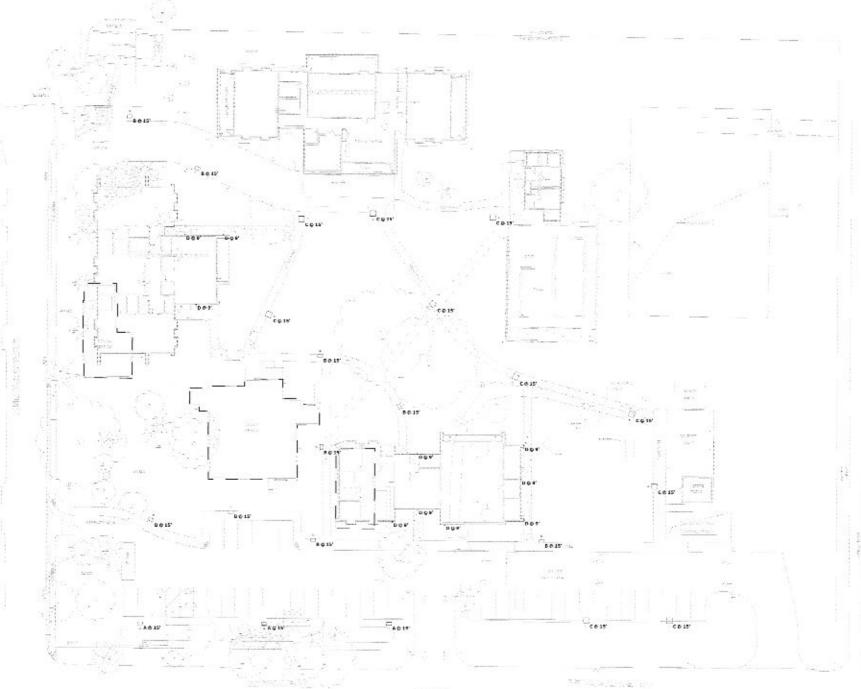
RIA

4 Σ

D

LIGHTING

SITE



Plan View Scale - 1" - 30%

DESIGNER'S NOTE:
THE ENGINEER AND/OR ARCHITECT MUST DETERMINE APPLICABILITY OF THE LAYOUT TO EXISTING / FUTURE FIELD CONDITIONS. THIS LIGHTING LAYOUT REPRESENTS ILLUMINATION LEVELS CALCULATED FROM LABORATORY DATA TAKEN UNDER CONTROLLED CONDITIONS IN ACCORDANCE WITH ILLUMINATING ENGINEERING SOCIETY (IESNA) APPROVED METHODS. ADDITIONALLY, THE PREPARER USED INFORMATION PROVIDED BY THE CUSTOMER. IF/WHEN SUFFICIENT INFORMATION WAS NOT PROVIDED, PREPARER USED EDUCATED ASSUMPTIONS. ACTUAL PERFORMANCE OF ANY MANUFACTURER'S LUMINAIRE(S) MAY VARY DUE TO VARIATION IN ELECTRICAL VOLTAGE, TOLERANCE IN LAMPS, AND OTHER FIELD CONDITIONS NOT ACCOUNTED FOR IN THIS PHOTOMETRIC ANALYSIS.

THESE LIGHTING CALCULATIONS ARE NOT A SUBSTITUTE FOR INDEPENDENT ENGINEERING ANALYSIS OF LIGHTING SYSTEM SUITABILITY AND SAFETY. THE ENGINEER AND/OR ARCHITECT IS RESPONSIBLE TO REVIEW FOR ENERGY CODE AND RELEVANT LIGHTING QUALITY COMPLIANCE.

LIGHTING SLIG Date STATE STATE

*	





0

I

U

S

elan **E2.0**

PHOTO-

METRIC

Designer
SLIG
Date
3/24/020
Scale
SEE DRAWINGS
Drawing No.
RLV-6
Summary

2 of 2

CITY OF KIRKWOOD

APPLICATION FOR PLANNING AND ZONING COMMISSION ACTION

DATE: Oct is 2020	ZONING DISTRICT:	S: 8005 Greyer Rd Kirkwoon no 63122 R-3 LOT SIZE:
	ACTION REQUESTE	ED
Zoning Change From	□ Righ	Plan Review nt-of-Way/Easement Vacation er: sts:
	Signature: City: K101	Phone No.: 기식 기식 인 2 5 3 3 1 2 2 2 2 2 2 2 2 2 2 2 2 2 2 2 2 2
Agent's Name		
Mailing Address:	Oignature	Phone No.: State: Zip:
E-mail Address:	Oity.	StateZIP:
(NOTE: The petitioner's agent, if listed, shall receive	the official notice of public hear PROPERTY OWNER	
Signature required or submit proof petitioner has let Name: CIVSEPPE PROFETA C Signature: GA Address: 300 S GRUGER Rd City/State/Zip: KIRK WOOD M O GOILL Phone: 314-740 1539	Name: Signature: Address: City/State/Zip	
20 *CO.	FOR CITY USE ONLY	Y
Subdivision, Preliminary (Detached Single Vacation, Easement: \$75 Vacation, Right-of-way: \$100 Zoning Code Amendment: \$1,000	ceived: \$ 1,000	Agenda Date: 11-4-2020 OO/Acre or portion over one acre) = \$ /Each = \$ O/Lot = \$ O (includes SPR fee) + \$25/acre or portion over one acre Lot = \$
Final Subdivision F	Plat/Community Unit Plan/B-40	
Date Received: Total Recei	ved: \$ B4 Development Plan Amendm n public hearing is not required) thout public hearing \$500; With period = \$ al: \$300 D/Foot = \$ g District (Final): \$500 t Amendment: \$300 Lots @ \$100/Lot = \$	Agenda Date: ment (when public hearing is not required): \$1,000 0: \$500
 Subdivision Plat Development Plan Amer Y:\PlanningAndZoning\FORMS\PetitionForm 	ndment: \$200	

Giuseppe Profeta

Business OwnerPeppe's Apt 2

Email: Peppesapt2@att.net Phone: 314-740-2539

To:

City of Kirkwood


The restaurant known as Peppe's Apt 2, located on 820 South Geyer Rd, Kirkwood MO 63122 was opened more than 10 years ago. Over the years, the business has served the community with exceptional quality products and customer service. We have become part of Kirkwood's economical landscape and hope to continue our contribution for many years to come.

This year has presented new challenges to which we have adapted to our maximum ability.Covid-19 restrictions impacted the number of people we can sit inside the relatively small space. Pre-Covid-19 we were able to have 13/14 tables inside with a maximum capacity of 48 people. Currently, we have 6 tables with a maximum capacity of 24 people. We have been fortunate to use the outdoor space during the summer and early fall months. But it will be very challenging to continue to use the outdoor space as winter approaches. As a result, we are requesting approval to utilize part of the space available in the second floor of the building. This space will assist in bringing our table/seating count to the precovidlevels while continuing to adhere to social distancing guidelines established by the appropriate authorities. Please also consider that not all tables will be filled to their maximum keeping us well below occupancy levels. Since the plan is to bring the table/seating count to pre-covid levels, there will not be any impact on the number of employees and business hours.

Pictures of the space on the second floor are included with this application and will give you further insight into the project.

Sincerely

Giuseppe Profeta





October 28, 2020

Giuseppe Profeta 800 South Geyer Road Kirkwood, MO 63122

SENT VIA EMAIL: peppesapt2@att.net

SUBJECT: PZ-6-21; 800 South Geyer Road - Peppe's Apt. 2

Special Use Permit Amendment (Restaurant w/ Outdoor Seating)

Mr. Profeta:

The City of Kirkwood Public Services Department is in receipt of your application for the item referenced above related to a Special Use Permit amendment for the existing restaurant located at 800 South Geyer Road. This item will be placed on the Planning and Zoning Commission agenda for its meeting at 7:00 p.m. on Wednesday, November 4, 2020. The meeting will be held via Zoom and information to join this meeting will be provided to you at a later date. City Staff will make an introduction presentation regarding the request at this meeting. You, or your representative, should attend this meeting to present any additional information on this item to the Commission and answer any questions the Commission members may have.

The Planning and Zoning Commission will review the application in accordance with the Zoning Code. The Public Services Department has the following comments concerning the application:

- Please note that Staff understands your request to be an expansion into the 2nd floor of the
 existing building; however, due to site constraints no additional seating capacity is
 recommended. The increased physical space is assumed to allow you to create more
 space between tables.
- All work related to this petition must comply with all Kirkwood Ordinances including, but not limited to, building and fire codes. It is recommended that you continue to have conversations with the City's Building Commissioner and Fire Marshal to better understand what improvements will be required under the proposed scope.

This is a preliminary review of the application. The Planning and Zoning Commission and Public Services Department will review the application in detail and provide further comments as necessary. This preliminary review is not an approval or acceptance of any part of the application submitted.

The applicant is further advised that it is the applicant's responsibility to follow their petition through the entire process and to satisfy all submittal requirements and deadlines. Also note, this application and review does not grant the applicant any special rights, privileges, or immunities, and that all provisions of the Kirkwood Code of Ordinances shall apply.

Sincerely,

CITY OF KIRKWOOD

Jonathan D. Raiche, AICP Planning & Development Services Director

314-984-5926

raichejd@kirkwoodmo.org

				tion of the	
			20		
	18				

OUTSIDE PICS





	5 7		

PRE-COUID SAMPLE PICS



			9





PRE COUID PICTURES SAMPLE PARTY



LOUID & FUTUREUSE






proposed those 1



KITCHEN FOR STAGING - BUS SQUER STATION



proposed thore 2

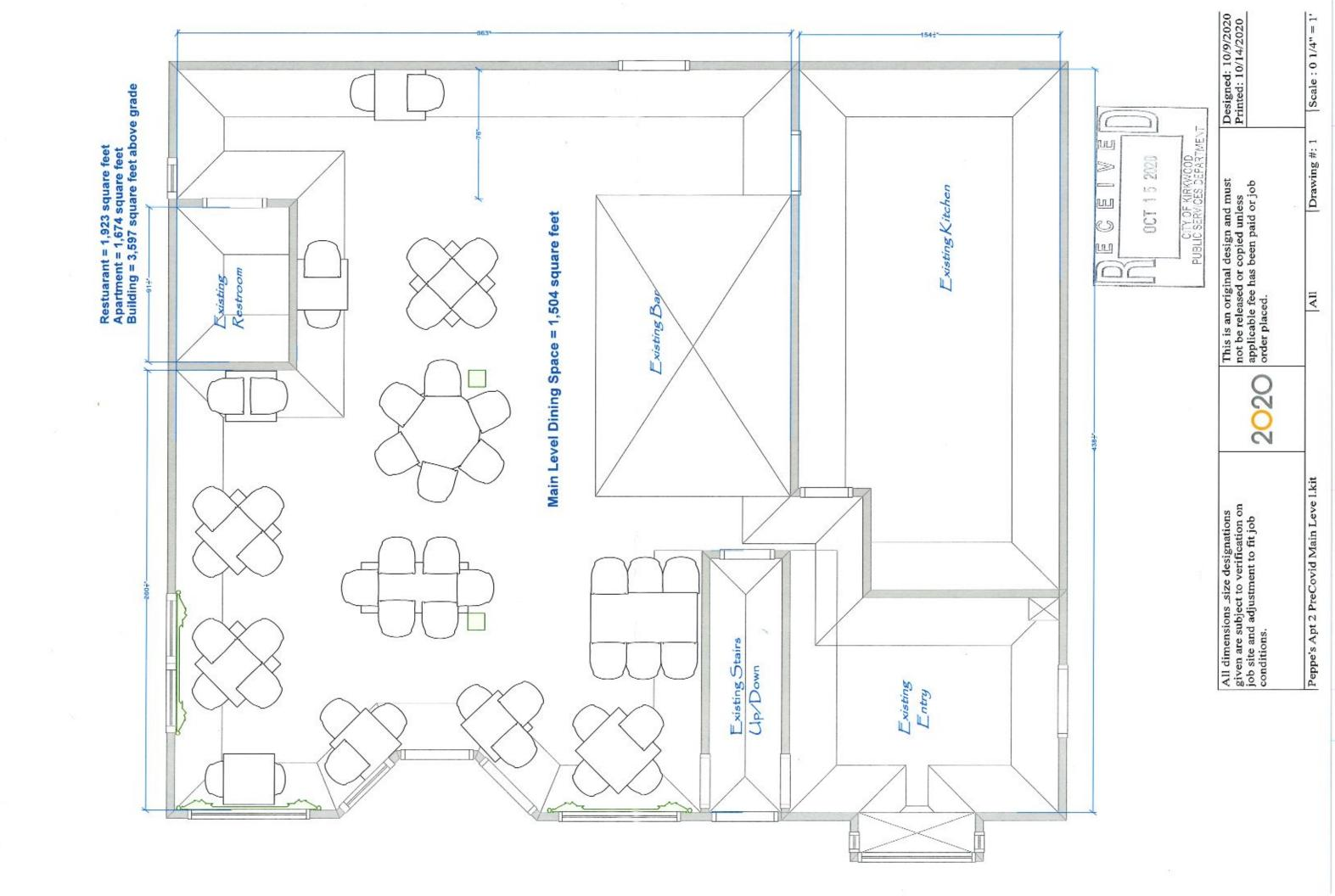


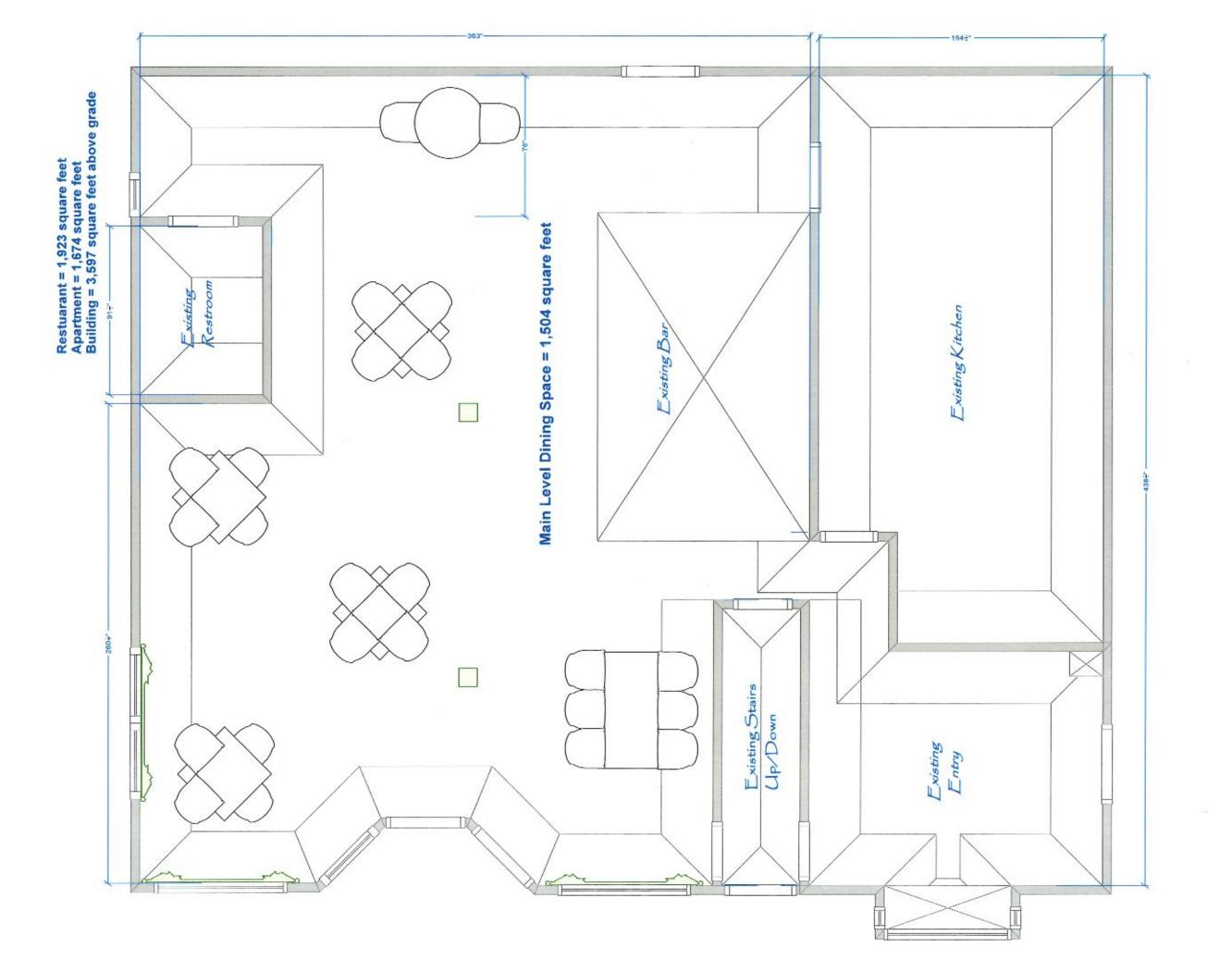
Proposed table 3



proposed to Die 4

		₩





All dimensions size designations given are subject to verification on job site and adjustment to fit job conditions.

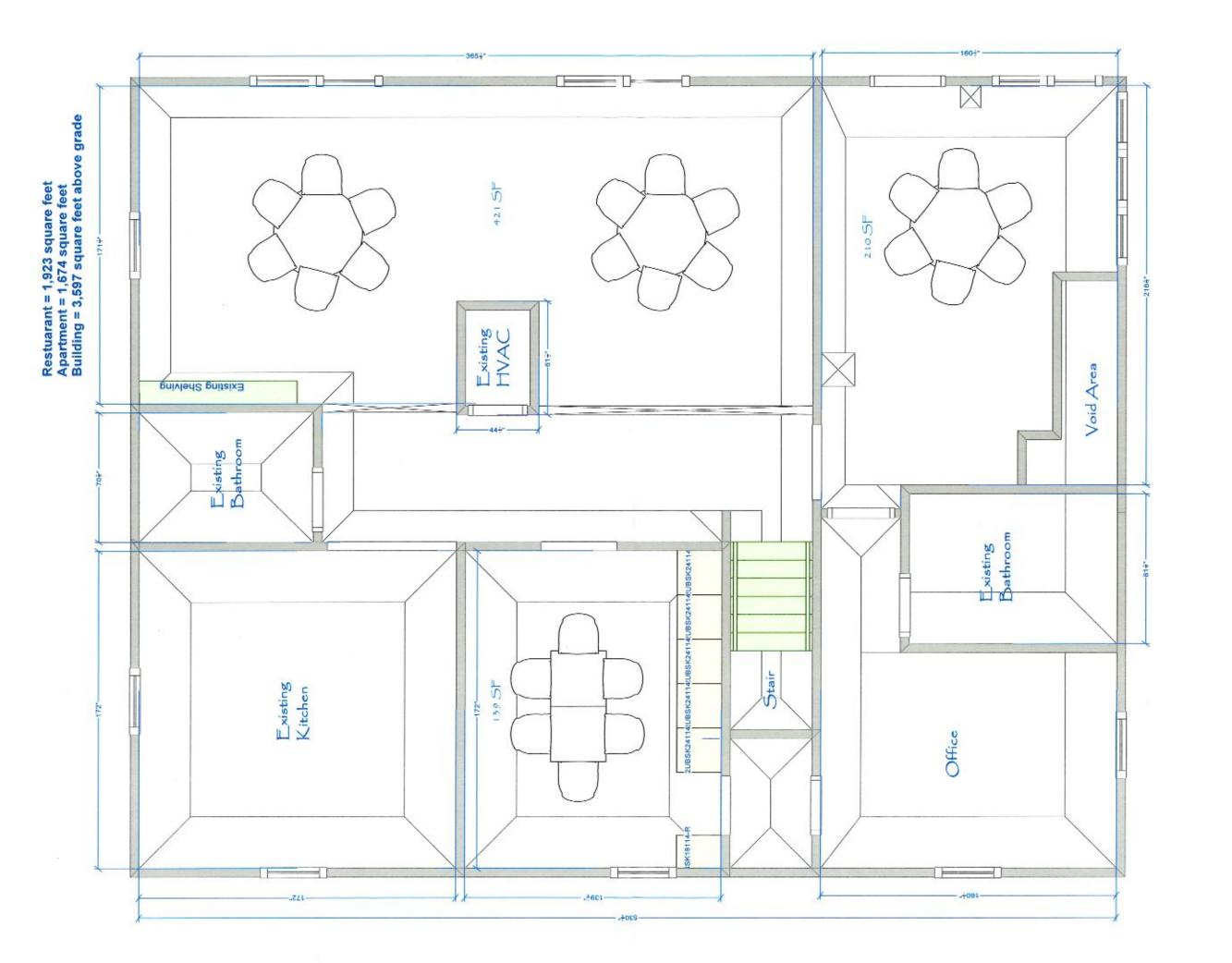
Peppe's Apt 2 Main Level Covid.kit

2020 applicab order pla

This is an original design and must not be released or copied unless applicable fee has been paid or job order placed.

Designed: 10/9/2020 Printed: 10/14/2020

#II			
9			

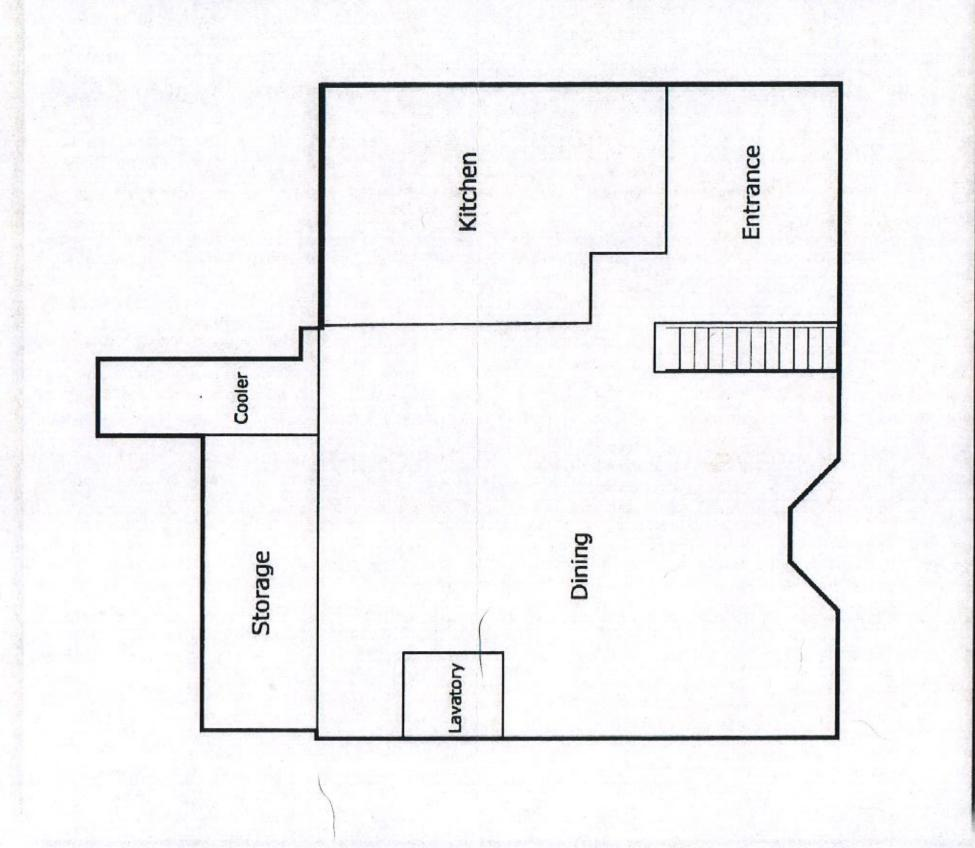


2020 Peppe's Apt 2 Proposed 2nd Floor A.kit All dimensions _size designations given are subject to verification on job site and adjustment to fit job conditions.

This is an original design and must not be released or copied unless applicable fee has been paid or job order placed.

Designed: 10/9/2020 Printed: 10/14/2020

#		es established	





2020 – 3rd Quarter Update - EnVision Kirkwood 2035 Quick Guide

	ousing & Neighborhoods GOALS	OBJECTIVES	Action Items	Champion	Priority (Short: 1-3 years Mid: 4-6 years Long: 7+ years)	Projected Duration	Status
1	Develop Design Standards for new construction and additions that are appropriate and contextual	1.A. Establish more prescriptive design standards that address in-fill housing design standards, materials, and construction methods.	1.A.1 Establish a committee of staff and ARB members to review the current architectural design standards including whether or not they are binding. 1.A.2 Draft revisions to the code that provide more prescriptive details to achieve acceptable contextual design in all areas of Kirkwood. These include, but are not limited to, Floor Area Ratio and Lot Coverage requirements. 1.A.3 Present to Council for adoption.	Public Services Department/ Planning	Short	ु 2 years	October 2020 — City Staff worked with a consultant team, Steering Committee made of P&Z members and City Councilmembers, and the ARB to include necessary revisions to the ARB guidelines as part of the code review project, Kirkwood By Design. The draft plan was amended and recommended by the P&Z Commission and the City Council held a public hearing for adoption in February of 2020. Adoption has been delayed due to COVID-19, but is hopeful by the end of 2020.
		Encourage developers and property owners to rehabilitate existing structures and to use green building strategies.	1.B.1 Create a Committee to research and develop potential incentive programs. 1.B.2 Determine management of the program. Create an application and review, reward process. 1.B.3 Develop a schedule of implementation. 1.B.4 Create an outreach advertisement program to local developers and the community.	Public Services Department/ Planning	Mid	1.5 years	
2	Maintain quality housing through property maintenance efforts	2.A. Create opportunities to help residents with existing property maintenance issues.	2.A.1 Investigate state, federal or self-created programs that may be feasible within Kirkwood. 2.A.2. Establish incentive amounts, qualifying criteria and an administrative review process. 2.A.3 Advertise program to the community. 2.A.4 Implement program.	Public Services Department/ Building	Short	1 year	
		2.B. Establish vacant building registration/inspection program to prevent property maintenance issues.	2.B.1. Evaluate the current vacant and derelict property procedures. Determine the level of need for a registration. 2.B.2. Establish a registration process. 2.B.3. Set up a GIS database of properties with associated contact information to allow for more efficient inspections.	Public Services Department/ Building	Short	1 year	

		2.C. Develop a homeowner brochure that addresses maintenance best practices and resources.	2.C.1 Working with City staff and reviewing other communities' brochures, identify the appropriate information to include in the brochure. Craft the brochure content, have reviewed and finalized. 2.C.2 Promote the brochure at city-owned facilities and through the website and social media platforms and with appropriate organizations. 2.C.3 Create and implement a strategy for distributing the brochure to home owners and land owners that have been cited for maintenance violations.	Public Services Department/ Building	Short	1 year	
		3.A. Strengthen city historic district and landmark regulations to preserve historic structures architectural character.	3.A.1 Establish a Joint citizen/staff committee to review the demolition, addition and new construction processes. 3.A.2 Review the adopted Landmarks Commission (Historic Preservation) Code. 3.A.3 Update the historic inventory forms for landmark properties to identify features that should not be altered. 3.A.4 Draft and prepare a new ordinance that protects landmarks, historic districts and historic homes from demolition as well as alterations that render them noncontributing.	Public Services Department	Short	3 years	October 2020 3.A.1: Completed by a Landmarks Commission subcommittee. 3.A.2: Completed by a Landmarks Commission subcommittee. 3.A.3: Not started. Will be undertaken by staff. 3.A.4: A new ordinance has been drafted. The next step will be to present the revision to the City Council at a work session.
3	Preserve historic buildings and neighborhoods	3.B. Strengthen current regulations to limit teardowns of existing historic buildings and promote rehabilitation.	3.B.1. Form a multi-disciplinary committee to review potential policies or regulations to discourage and/or regulate demolitions. 3.B.2. Draft a recommendation for approval from City Council. 3.B. 3. Adopt demolition limitation regulations.	Public Services Department/ Planning	Mid	2 years	October 2020 3.8.1: Discussed by a Landmarks Commission subcommittee for structures older than 75 years. 3.8.2: A recommendation for treatment of demolition of structures older than 75 years is in the draft Landmarks ordinance. 3.8.3: A new ordinance has been drafted. The next step will be to present the revision to the City Council at a work session.
4	Promote housing to accommodate residents of various ages, abilities and	4.A. Support the development of senior- oriented housing and accessible home design.	4.A.1 Research implementation methods such as through minimum requirements or an incentive program. 4.A.2. Set up a roundtable discussion with the building community to receive feedback. Distribute feedback. 4.A.3. Write, present and approve an ordinance.	Public Services Department	Long	3 years	
	socio-economic needs	4.B. Encourage higher density residential/mixed-use in appropriate areas.	4.C.1. Determine the need for downtown housing.	Public Services Department	Mid	4 years	October 2020 – Many of the recommendations from the Downtown Master Plan related to mixed-use and multifamily in the B2 District have been

			4.C.2 Determine action steps to incentivize dense residential developments near downtown if needed. 4.C.3 Consider potential for the allowance of accessory/secondary dwelling units. 4.C.4 Develop and review potential text amendments to the Zoning Code for comment and consideration. 4.C.5 Adopt changes to the Zoning Code as applicable.				adopted. Multifamily was added as a permitted use in B2 in certain areas to promote multifamily development. Other code recommendations for B2 and R5 were incorporated into the Kirkwood By Design code review and are awaiting City Council adoption that is anticipated before the end of 2020.
		5.A. Provide walkable connections between residential areas and neighborhood commercial areas.	5.A.1 Review sidewalk gap list from the 2015 Pedestrian and Bicycle Master Plan. 5.A.2 Determine if sidewalk construction is feasible as part of a new street project. 5.A.3 Evaluate potential bike routes that can be added based on the bicycle/pedestrian plan. 5.A.4 Construct sidewalks and bike routes as part of street project.	Public Services Department	Mid	Ongoing	
5	Preservé and enhance neighborhood retail and services within existing neighborhood centers	5.B. Review existing zoning regulations for identified neighborhood village retail, areas.	5.B.1 Create a Steering Committee that works with Staff to review Kirkwood's current neighborhood business district regulations. 5.B.2 Ensure design standards and codes help facilitate future development and improvements to existing neighborhood villages to meet the vision identified by the community. 5.B.3 Working with the immediate property owners identify and document any unique needs or standards that pertain to the specific area and include within the set of zoning regulations. 5.B.4 Implement revisions to the zoning regulations as needed.	Public Services Department/ Planning	Mid	3 years	October 2020 — City Staff worked with a consultant team, Steering Committee made of P&Z members and City Councilmembers, and the ARB to include necessary revisions to the ARB guidelines as part of the code review project, Kirkwood By Design. The draft plan was amended and recommended by the P&Z Commission and the City Council held a public hearing for adoption in February of 2020. Adoption has been delayed due to COVID-19, but is hopeful by the end of 2020.

3 - Mobility & Infrastructure

	GOALS	OBJECTIVES	Action Items	Champion	Priority (Short: 1-3 years Mid: 4-6 years Long: 7+ years)	Projected Duration	Status
		1.A. Maintain and update a pavement condition index for all city streets.	1.A.1 Update current PCI as projects are completed and maintenance is performed. 1.A.2 Consider a comprehensive review of city streets every 3 to 5 years to renew the PCI. 1.A.3 Incorporate short and long-term projects into the City Capital Improvement Plan.	Public Services Department, Street Department	Short	Ongoing	
	22	1.B. Implement the recommendations of the Electric Distribution Study.	1.B.1 Integrate the modernization plans into the City's future CIP and finalize funding. 1.B.2 Create an implementation schedule. 1.B.3. Begin modernization upgrades per the implementation schedule.	Kirkwood Electric	Short	5 years	
1	Improve the maintenance and reliability of Kirkwood's infrastructure and utilities with consideration of technological advances	1.C. Implement the recommendations of the Water Distribution Study.	1.C.1 Prioritize water main replacements based on critical need. 1.C.2. Utilize infrastructure renewal fee revenue to replace water mains. 1.C.3. When possible coordinate water infrastructure replacements with street reconstruction projects. 1.C.4 Implement other stated system improvements as practical.	Public Services Department, Water Department	Short	Ongoing	October 2020 - The following water main projects were conducted: 1) Dougherty Ferry Water Main Replacement (Ballas to Lindeman)- Construction is ongoing Installation, testing, and service transfers are complete. Restoration is on-going. 2) No. 1 Park Mixing System-NTP 10/5/20; Construction on-going. 3) Marshal Road Pressure Reduction Vault- (NTP, to be determined) Fall construction-
		1.D. Study the impact of infill and new construction on storm water issues throughout the community.	1.D.1. Hire a consultant to create a stormwater management plan to augment the county-wide SWMP. 1.D.2. Include the removal of barriers to encouraging green infrastructure in the new plan.	Public Services Department, City Forester	Short	Z years	COMPLETE

			1.D.3 Amend the Code of Ordinances to implement stormwater controls and create specific standards within Kirkwood. 1. D.4. Create an outreach program to encourage and educate homeowners and developers on the use of BMPs.				
X.		2.A. Enhance sidewalk connectivity between neighborhoods, parks, schools and commercial areas.	2.A.1 Re-evaluate and update the sidewalk gap priority list created from the 2015 Pedestrian and Bicycle Plan. 2.A.2 Determine if sidewalk construction or improvements are feasible as part of any and all new street projects. 2.A.3 Coordinate with local schools to pursue grant monies to improve sidewalk connections around schools.	Public Services Department	Mid	Ongoing	
	5-	2.B. Identify key pedestrian routes for improved street lighting to promote safety.	2.8.1 Determine appropriate pedestrian routes that require streetlight improvements. 2.8.2 Prioritize improvements into phases if needed. 2.8.3 Research outside funding opportunities that could supplement City funds. 2.8.4 Evaluate new streetlights to determine if expansion is feasible.	Kirkwood Electric, Public Services Department	Mid	2 years	
2	Become a more walkable and bike-able community	2.C. Consider adoption of a Complete Streets Ordinance.	2.C.1 Research nation-wide best practices for Complete Streets ordinance. 2.C.2 Draft Complete Streets ordinance. 2.C.3 Approve Complete Streets ordinance. 2.C.4 Develop a multi department committee, chaired by Public Services Department, to implement the Complete Streets ordinance.	Public Services Department/Planning	Short	2 years	October 2020 – The City Council formed a Vision Zero Taskforce and has approved the City Staff and Taskforce to pursue a consultant to develop a Vision Zero Action Plan and to develop an updated Complete Street Ordinance. Project is budgeted in FY21 but was put on hold due to COVID-19. In the interim, Staff has worked with a consultant to develop a Traffic Calming Guide that will be implemented through a multi-department committee and will be a part of the larger Vision Zero and Complete Streets processes.
		2.D. Improve major intersections and identified gateways with enhanced streetscaping elements.	2.D.1 Prepare a plan for the development of gateways throughout the city. 2.D.2 Identify a financial mechanism (general fund, private monies, grants) for implementation of gateway elements. 5.A.3 Prioritize the gateways within Kirkwood.	Public Services Department	Long	2 years	October 2020 — The City budgeted in FY21 to have a consultant provide streetscape design services. This project has been put on hold due to COVID-19. Staff continues to work with MoDOT on the Route 100 project

			5.A.4 Implement the recommendations of the gateway plan.				with City contributions focused on enhanced pedestrian elements including entryway monuments and landscaping/hardscaping at prominent intersections.
		2.E. Implement Argonne Drive streetscaping improvements to improve appearance and walkability in the downtown area.	2.E.1 Submit Argonne Project for federal grant consideration. 2.E.2 Implement the project.	Public Services Department	Mid	3 years	October 2020 - The City has re- submitted for a grant in FY21 through the Transportation Alternative Program (TAP) and is awaiting notification for awarded projects.
		2.F. Implement the recommendations of the Kirkwood Pedestrian and Bicycle Master Plan.	2.F.1 Integrate the recommendations into the City's future CIPs. 2.F.2 Explore potential outside funding to expand implementation. 2.F.3. Construct the various improvements as part of capital projects.	Public Services Department	Short	Ongoing	October 2020 — Kirkwood is partnering with Sunset Hills, Fenton, St. Louis County, GRG and MoDOT to create a multiuse trail for the new I-44 bridge over the Meramec River. Construction anticipated late 2020 or early 2021.
		3.A. Adopt traffic/access management standards to promote safe movement through commercial areas.	3.A.1 Evaluate best practices in the St. Louis region and nation-wide. 3.A.2 Draft access management standards 3.A.3 Adopt access management standards. 3.A.4 Implement access management standards as part of the development process.	Public Services Department	Mid	3 years	
3	Promote efficient and safe movement of people and goods throughout Kirkwood	3.B. Install traffic calming elements at applicable locations.	3.B.1 Evaluate and update the current criteria and create a procedure for the implementation of appropriate traffic calming techniques within the City. 3.B.2 Create a standard review process for streets selected for upgrade, evaluate for traffic calming enhancements and implement. 3.B.2 Pursue grants to implement traffic calming elements.	Public Service's Department	Mid	Ongoing	October 2020 — A raised intersection at Taylor and Monroe has been installed which is believed to be the first such intersection in a public roadway in the region. The City developed a Traffic Calming Guidance document in April 2020. The City will be creating a Traffic Calming working group to develop and implement A traffic Calming program.
4	Evaluate and update parking standards City-wide	4.A. Study the need for additional parking In the downtown area.	4.A.1. Conduct a downtown parking study. 4.A.2. If a demand is present, review all options for new parking including new lots, new structures, and shared parking opportunities.	Public Services Department/Planning	Short	4-6 years	COMPLETE

	4.A.3 Develop a financial strategy to study and secure appropriate funding for additional parking.				
4.B. Review parking code and investigate the need for new parking standards to meet city-wide market demand, while protecting residential neighborhoods.	4.8.1 Review national parking standards and establish best practices that apply to Kirkwood. 4.8.2 Identify overall parking objectives for the city and prioritize the issue(s) that require immediate attention. 4.8.3 Draft and adopt an ordinance amending the Zoning Code to reflect current national parking best practices.	Public Services Department/Planning	Short	4 years	October 2020 – The Kirkwood By Design code review resulted in a review of all parking requirements and includes the adjustment of many parking ratios to meet current best practices. This is awaiting City Council adoption, but is hopeful by the end of 2020.
4.C. Where feasible, create additional on- street parking to meet demand.	4.D.1 Conduct a feasibility study of possible road diet locations throughout Kirkwood. 4.D.2 Do a test of the proposed changes with temporary striping and other materials for a period to determine traffic flow impact and public response. 4.D.2 Pursue grant opportunities for road diet projects. 4.D.3 Implement road diet projects with the goal of additional street parking and streetscape improvements.	Public Services Department	Mid	2 years	

.

4 - Active Living & The Environment

	GOALS	OBJECTIVES	Action Items	Champion	(Short: 1-3 years Mid: 4-6 years Long: 7+ years)	Projected Duration	Status
		1.A. Implement the recommendations of the adopted Parks Master Plan.	1.A.1 Review and implement recommendations of 2005 Parks Master Plan. 1.A.2 Determine if an update to 2005 Parks Master Plan needs to occur. 1.A.3 Begin to Plan for a new Parks Master Plan.	Park Board	Short	5 years	October 2020- New pavilion added in Kirkwood Park. Playground in Mitchell Park completed. Many projects are on hold due to pandemic.
1	Provide amenities that create opportunities for active & healthy lifestyles	1.B. Promote and grow multi-generational fitness and health programs for all citizens.	1.B.1 Survey residents on new or additional classes and possible locations that should be considered. 1.B.2 Review findings of survey and determine feasibility of new programs. 1.B.3 Introduce new offerings and locations in recreation calendar and mailers.	Parks & Recreation Department	Mid	2 years	October 2020- Most exercise programs are still on hold as result of pandemic. A select number of exercise programs have started again including: Zumba Essentrics Stretch Senior Fitness Stretching with Gary Pilates with Gary.
2	Maintain open space and natural areas	2.A. Coordinate with outside organizations to help with continued support and stewardship of Kirkwood Natural Amenities.	2.A.1 Work with the existing organizations responsible for maintaining the parks to identify types of maintenance and stewardship needs. 2.A.2 Identify potential partner agencies and organizations that could provide support to those areas. 2.A.3 Work with partner organizations to develop specific maintenance and stewardship plans and investigate the possibility of creating a pilot projects and programs. 2.A.6 Review maintenance and stewardship programs and measure local impacts on an ongoing basis.	Parks & Recreation Department	Short	3 years	
	1911,0101	2B. Continue to grow and promote volunteer programs.	2.8.1 Continue promotion of K-PAC to City residents and businesses 2.8.2 Identify new groups in which to market K-PAC. 2.8.3 Review goals of K-PAC and Identify new programs and additional goals 2.8.4 Identify other volunteer or civic groups to partner together	Parks & Recreation Department	Short	5 years	October 2020 - volunteer program on temporary hiatus due to pandemic. Will be resurrected when conditions allow. Prior to suspension of program number of volunteer hours continued to grow.

Priority

4 - Active Living & The Environment

GOALS

OBJECTIVES

Priority (Short: 1-3 years Mid: 4-6 years Projected Long: 7+ years) Duration Status

	GUALS	ODJECTIVES	Action rems	champion	coults to Acqual	Dalation	Status
		2.C. Integrate native plantings into city projects and private development that are low maintenance and require minimal care.	2.C.1 Review existing native landscape programs and initiatives in nearby communities. 2.C.2 Decide the proper method to promote native plantings. 2.C.3 Enact a program to educate developers and residents of native plantings options, including trees, into new and infill developments.	Public Services Department	Mid	4 years	
		3.A. Develop a master plan for addressing the preservation and expansion of the urban forest.	3.A.1 Identify issues and objectives to address. 3.A.2 Outreach to the community for feedback. 3.A.3 Establish an implementation plan between City and affiliated partners.	Public Services Department	Short	4 years	
3	Promote a thriving and healthy urban forest	3.B. Create a tree preservation ordinance to protect old growth trees and promote new plantings.	3.B.1 Determine a clear direction from the community. 3.B.2 Finalize the tree ordinance based on community input and submit to City Council for adoption. 3.B.3 Create an outreach campaign for Community residents and builders to ensure understanding of the ordinance and the long-term benefits. Include this information in any property maintenance and permitting materials.	Public Services Department	Short	2 years	COMPLETE
		3.C. Inventory, inspect, and maintain all public trees on a continual basis.	3.C.1 Analyze the inventory data to create a full understanding of the age and condition of Kirkwood's Urban Forest and what steps are necessary to maintain and enhance it. 3.C.2 Apply for grants to fund recommendations of the inventory.	Public Services Department	Short	2 years	
4	Increase Sustainability in the Community	4.A. Partner with neighborhood groups and schools to facilitate community gardens.	4.A.1 Review the Zoning Code and other City regulations to identify any potential barriers to community gardens. Eliminate barriers as needed. 4.A.2 Coordinate with existing organizations to determine interest and feasibility for community gardens. 4.A.3 Promote community gardens.	Parks & Recreations Department	Short	4 years	October 2020 – During the Kirkwood By Design code update, provisions were included to explicitly allow community gardens in all residential districts subject to certain conditions to ensure proper maintenance. Adoption of new ordinances are hopeful by the end of 2020.

Action Items

Champion

4 - Active Living & The Environment

Priority (Short: 1-3 years Mid: 4-6 years Projected

GOALS	OBJECTIVES	Action Items	Champion	Mld: 4-6 years Long: 7+ years)	Projected Duration	Status
	4.B. Continue to educate the community about recycling and explore new recycling opportunities.	4.B.1 Review current promotional practices. 4.B.2 Develop new educational materials and distribute via various city media outlets. 4.B.3 Seek partnerships with affiliated organizations to promote recycling program. 4.B.4 Explore increasing recycling cart sizes.	Sanitation Department	Short	2 years	
55	4.C. Create incentives for commercial and residential developers to practice green building.	4.C.1 Determine what methods can be implemented to promote or require LEED-certified or green construction in Kirkwood. 4.C.2 Draft Incentive program language and/or amendments to applicable codes. 4.C.3 Meet with commercial property owners, commercial and residential builders and leasing agents to discuss what incentives may best utilized. 4.C.4 Work to Implement programs and amendments.	Public Services Department/ Building	Long	3 years	
	4.D. Institute internal City agency and department recycling and efficiency programs and measures.	4.D.1 Appoint an internal working group of department representatives. 4.D.2 Meet with the department representatives to work on identifying opportunities for environmental efficiencies. 4.D.3 Identify priorities and implementation strategies for each department. 4.D.4 Implement these strategies and Measure the outcomes.	Administration Department	Short	4 years	

Vitali	GOALS	OBJECTIVES	Action Items	Champion	Priority (Short: 1-3 years Mid: 4-6 years Long: 7+ years)	Projected Duration	Status
1	Enhance Downtown with	1.A. Support the development of a new downtown Performing Arts Center.	1.A.1 Finalize Development Plans. 1.A.2 Plan for theater as hub of transitioning area on periphery of Downtown. 1.A.3 Realize synergies with institutional facilities/tourism generators. 1.A.4 Identify potential development options for adjacent real estate.	Parks & Recreation Department	Short	4 years	October 2020 – The COVID pandemic limited the events, but the grand opening of the PAC occurred in September. City Staff is still pursuing redevelopment of the adjacent city- owned property.
1	Entertainment Options	1.B. Attract a boutique hotel to serve the downtown area.	1.B.1 Hire a consultant to develop a feasibility study that would establish what kind of hotel could be supported in Kirkwood. 1.B.2 If a hotel is proven feasible, advocate for the project to attract a developer. 1.B.3 Coordinate with Special Business District and properly owners to solicit interest.	Public Services Department, Administration Department	Mid	5 years	October 2020 - Staff continues to work with the SBD, Chamber, and local property owners and developers to solicit interest in developing a hotel Downtown.
3	Support a balance of mixed- use residential development in	2.A. Establish adaptive re-use program for older buildings.	2.A.1 Evaluate best practices within the region and nation-wide. 2.A.2 Determine if fee incentives are appropriate. 2.A.3 Adopt adaptive re-use program. 2.A.4 Promote through affiliated partners such as the Chamber of Commerce.	Public Services Department, Downtown Special Business District	Mid	2 years	
2	the Downtown Area	2.B. Encourage mixed-use developments.	2.B.1 Review and identify potential financial and regulatory incentives to encourage mixed-use development. 2.B.2 Promote the identified incentives to the development community for use with mixed-use development. 2.B.3 Establish criteria to evaluate the merits of mixed-use financial incentive support.	Public Services Department/ Planning	Short	1 year	
3	Encourage High Quality Commercial Developments	3.A. Adopt stronger architectural regulations.	3.A.1 Review the adopted commercial architectural design principles. 3.A.2 Determine what specific districts or areas are the priority for creating sub-area plans.	Public Services Department/ Building	Mid	3 years	October 2020 – As part of the Kirkwood By Design project, the Staff and Consultant team worked with the ARB to make recommended changes to improve and strengthen the architectural design guidelines.

Vitalii	GOALS	OBJECTIVES	Action Items 3.A.3 Review current staffing availability to see whether or	Champion	Priority (Short: 1-3 years Mid: 4-6 years Long: 7+ years)	Projected Duration	Status Adoption has been delayed due to
			not a consultant should be hired to assist with public outreach and sub-area plan development.				COVID-19, but is hopeful by the end of 2020.
		3.B. Consider expanding the existing façade Improvement incentive program.	3.B.1 Identify commercial areas outside of the downtown area that would benefit from the establishment of a façade improvement program. 3.B.2 Determine if overall level of program funding and individual grant maximum is adequate. 3.B.3 Determine if the program could include a sustainability component. 3.B.4 Develop a process to implement the changes, and create measures to review efficacy of the program. 3.B.5 Create an educational program to reach out to existing and new property owners to encourage participation and Include the information and application on the City website.	Public Services Department, Downtown Special Business District	Short	4 years	
4	Fosler business opportunities in Kirkwood	4.A. Create a method for identifying underperforming properties in order to promote redevelopment.	4.A.1 Determine criteria of underperforming property traits. 4.A.2 Establish an inventory of properties that fall within the outlined criteria. 4.A.3 Establish partnerships with property owners and real estate professionals representing identified properties. 4.A.4 Utilize economic incentives, when feasible, to promote key catalyst projects.	Public Services Department	Short	3 years	October 2020 — Properties have been identified in various sub-area studies conducted in the past 4 years. Conversation with owners and developers are continual.
		4.B. Evaluate appropriate incentives for desired businesses.	4.B.1 Evaluate the success of current financial incentive programs and revise incentives as needed. 4.B.2 Research existing programs and develop overall criteria to determine incentive eligibility. 4.B.3 Refine scoring system for incentive eligibility based upon criteria to encourage a fair and objective evaluation process for presentation to decision-making bodies.	Administration Department, Finance Department, Public Services Department	Long	5 years	
		4.C. Promote a supportive environment for start-up and small businesses.	4.C.1 Evaluate current regulatory environment and programs for new businesses.	Administration Department, Public Services Department	Mid	4 years	October 2020 - A private development that includes co working space was approved in the first quarter of 2019

Vitality	GOALS	OBJECTIVES	Action Items	Champion	Priority (Short: 1-3 years Mid: 4-6 years Long: 7+ years)	Projected Duration	Status
			4.C.2 Develop a plan for creating new or additional programs. 4.C.3 Research the possibility of creating incubator space within the City with partner organizations.				and is nearing completion of construction for Summer 2020. Staff continues to promote this business concept to other developers.
		5.A. Monitor and improve the City's business attraction and retention programs.	5.A.1 Generate a list of appropriate questions for a survey. 5.A.2 Identify the businesses to receive the survey and determine best delivery format for the survey to ensure maximum response. 5.A.3 Develop a report that outlines new programs and make recommendations for improvement.	Public Services Department, Downtown Special Business District	Short	1 year	
5	Promote Kirkwood as a "Business-Friendly" Community	5.B. Develop an online resource center for all business-related issues and questions.	5.B.1 Determine content of online tool based on overall information needs that existing businesses and new startups are requesting. 5.B.2 Determine lead and partner organizations and responsibilities (i.e. Chamber of Commerce, Local Real Estate Firms, City, etc.). 5.B.3. Promote the one-stop center through economic development agencies, financial institutions and City information outlets.	Public Services Department, Downtown Special Business District, Administration Department	Short	2 years	ONLINE RESOURCE LAUNCHED
		5.C. Create Economic Development Strategy.	5.C.1 Review the current services provided for prospective and existing businesses. 5.C.2 Create a formal plan/strategy for Economic Development. 5.C.3 Consider the need of additional Staff resources to provide proper services.	Administration Department	Short	3 years	
		5.D. Conduct a comprehensive process and fee study to ensure Kirkwood is competitive with the region.	5,D.1 Survey comparable cities' development fees and review process timelines. 5.D.2 Evaluate current fees and process to determine opportunities for revision.	Administration Department, Public Services Department	Short	1 year	

GOALS	OBJECTIVES	Action Items	Champion	Priority (Short: 1-3 years Mid: 4-6 years Long: 7+ years)	Projected Duration	Status
		5.D.3 Adopt a revised fee schedule and amend Code of		1		
		Ordinances to allow for more streamlined review process if				
		necessary.			1	
		5.D.4 Review development fees and review process timelines on an annual basis – create a system for collecting customer feedback.				